
Map of Plymouth County Massachusetts 1857



A complete copy of the 1857 county map by H.F. Walling showing the names and locations of 1000s of houses, businesses, churches and schools as they were a century and a half ago. The 1857 map was the first comprehensive road map of the 25 towns of Plymouth County. The original map has been "taken apart" for this edition by scanning into 82 separate images*.

*This copy is not perfect. There are some missing names due to defects in the publishers' copy of the original. Portions of the Town of Hull and Hingham are missing, as are portions of some of the pictures which surround the original map.

Published July, 2003 Old Maps PO Box 54 West Chesterfield, NH

The Map of Plymouth County - 1857



The original map is a large wall map - measuring about 5' square.

Outline Map and List of Towns

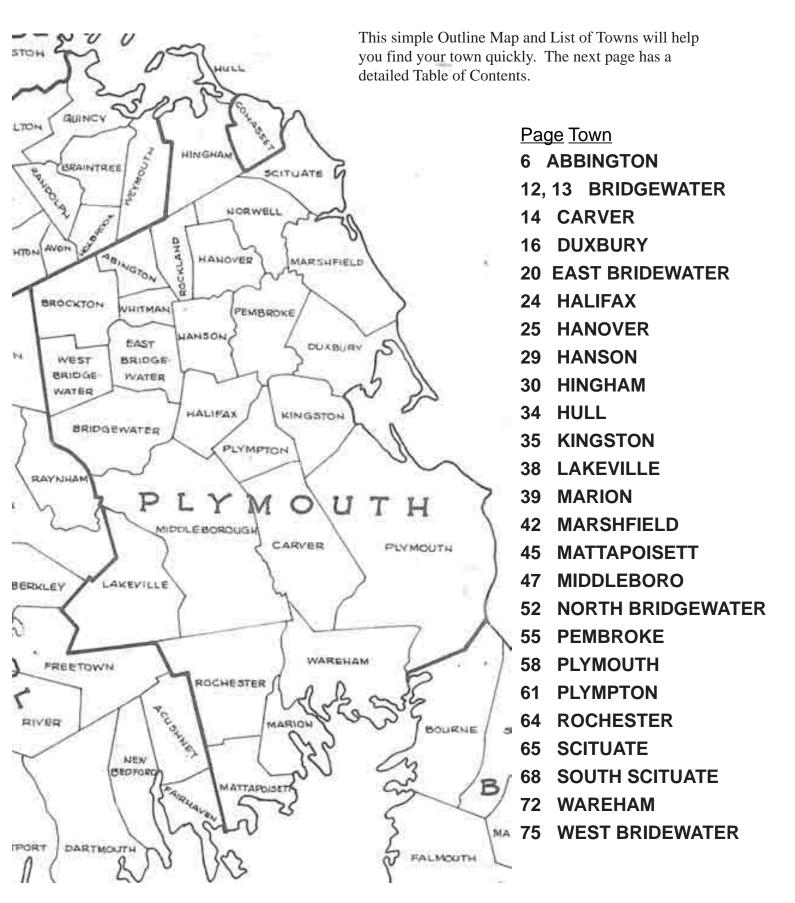
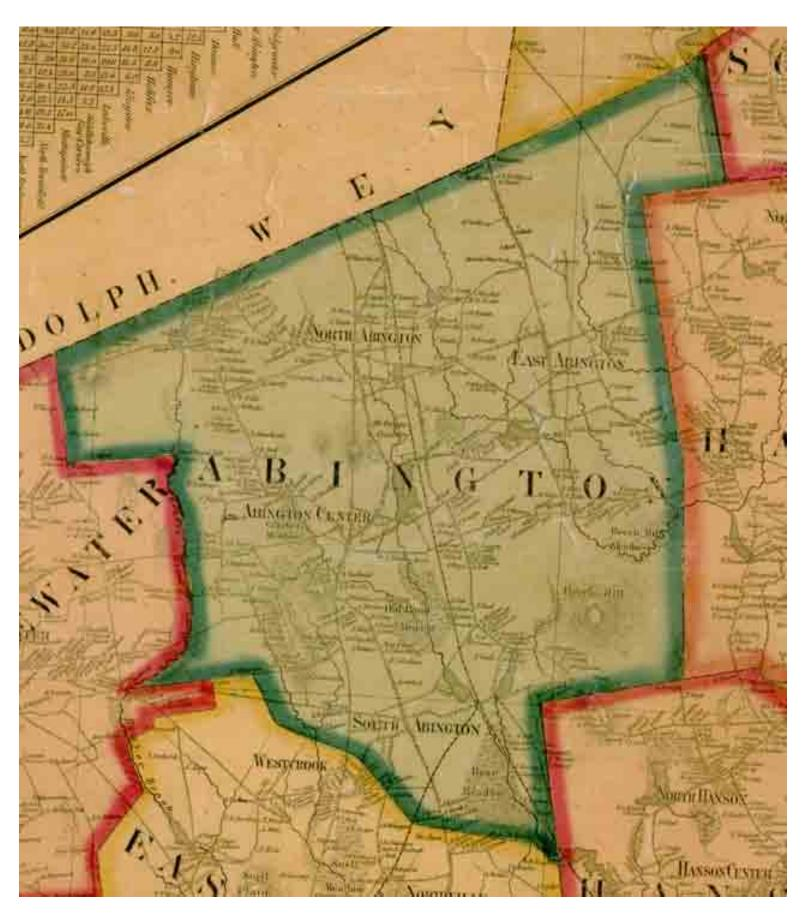


Table of Contents

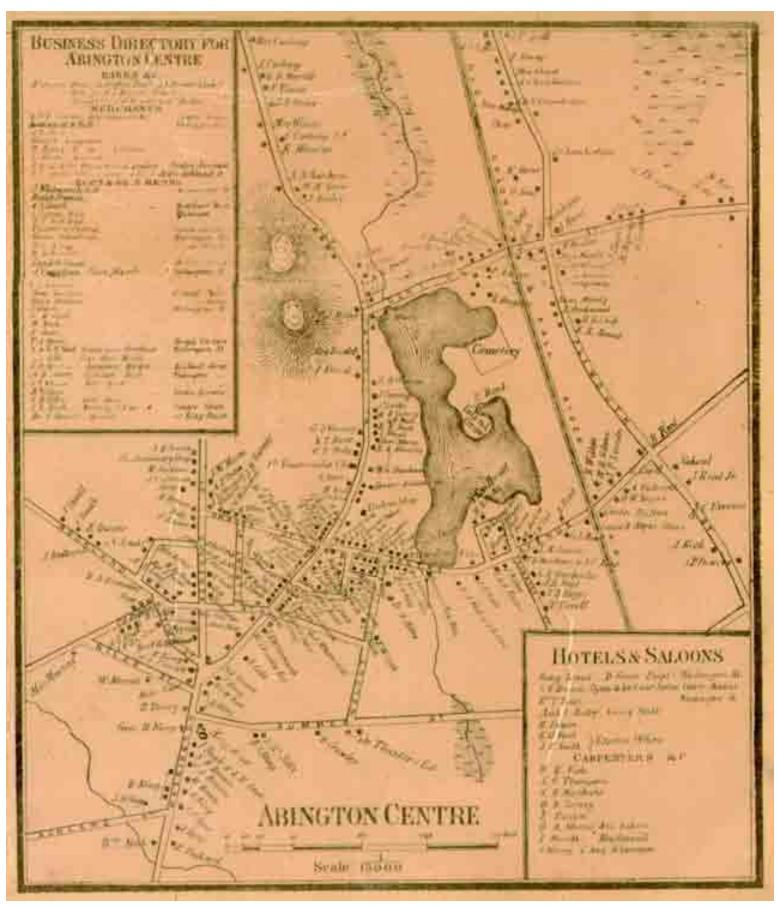
| Town # | | <u>Page</u> | | | |
|--------|--------------------------------|-------------|----|--|----------|
| | Title Page | 1 | | Mattapoisett | 46 |
| | Whole Map Photo | 2 | 16 | MIDDLEBORO | 47 |
| | Outline map & List of Towns | 3 | | Eddyville & Waterville | 48 |
| | blank page | 4 | | Middleboro Four Corners | 49 |
| | Table of Contents (this file) | 5 | | Namasket | 50 |
| 1 | ABINGTON | 6 | | Titicut | 51 |
| | Abington Centre | 7 | 17 | NORTH BRIDGEWATER | 52 |
| | East Abington | 8 | * | North Bridgewater / Campello | 53 |
| * | North Abington | 9 | | Northwest Bridgewater | 54 |
| | Business Directory N. Abington | 10 | 18 | PEMBROKE | 55 |
| | South Abington | 11 | | Bryantville | 56 |
| 2 | BRIDGEWATER | 12,13 | | East Pembroke | 57 |
| | Bridgewater | 14 | 19 | PLYMOUTH | 58 |
| | Scotland | 15 | | Plymouth/Business Directory/Chil | 59 |
| 3 | CARVER | 16 | | Wellingsly | 60 |
| | North Carver | 17 | 20 | PLYMPTON | 61 |
| 4 | DUXBURY | 18 | | Plympton Centre | 62 |
| | Duxbury | 19 | * | Winetuxet | 63 |
| 5 | EAST BRIDGEWATER | 20 | 21 | ROCHESTER | 64 |
| | East Bridgewater Center | 21 | 22 | SCITUATE | 65 |
| | Joppa | 22 | | Scituate Center | 66 |
| | Northville | 23 | * | Scituate Harbor | 67 |
| 6 | HALIFAX | 24 | 23 | SOUTH SCITUATE | 68 |
| 7 | HANOVER | 25 | | Part of South Scituate | 69 |
| | Assinnippi | 26 | | Queen Anns Corner | 70 |
| | Hanover Four Corners | 27 | | South Scituate | 71 |
| | North Hanover | 28 | 24 | WAREHAM | 72 |
| 8 | HANSON | 29 | | Agawam | 73 |
| 9 * | HINGHAM | 30 | | Wareham Narrows | 74 |
| * | Cohasset (not in Plymouth Co.) | 31 | 25 | WEST BRIDGEWATER | 75 70 |
| | Hingham Centre & S.Hingham | 32 | | Cochesett | 76 |
| | Hingham Village | 33 | | West Bridgewater | 77 |
| 10 | HULL | 34 | | Data and Distance | 70 |
| 11 | KINGSTON | 35 | * | Data and Pictures | 78 |
| | Kingston | 36 | | Geological Map | 79 |
| 4.0 | Rocky Nook | 37 | * | Table of Distances | 80 |
| 12 | LAKEVILLE | 38 | | Olate Airis House / Olatistics | 81 |
| 13 | MARION | 39 40 | | Landing of Pilgrams 1620 Plymouth Court House | 82 83 |
| | Old Landing Sippican | 40 41 | * | Private House | 84 |
| 1.4 | MARSHFIELD | 41 | | | 85 |
| 14 | North Marshfield | 42 | | Old Meeting House Hingham Peirce Academy Middleborough | 86 |
| | South Marshfield | 43 44 | | Pilgrim Hall Plymouth | 87 |
| 15 | MATTAPOISETT | 44 45 | | Res. Hon. Daniel Webster | 88 |
| 15 | WAT TAPUISETT | 45 | | NES. HUII. Daillei Webstei | 00 |

^{*} Denotes a map or picture which has data loss

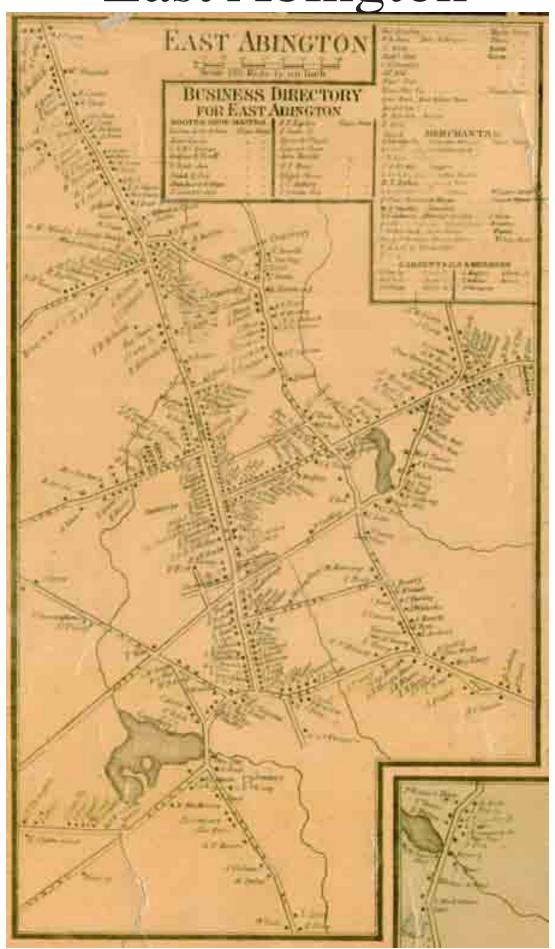
ABINGTON



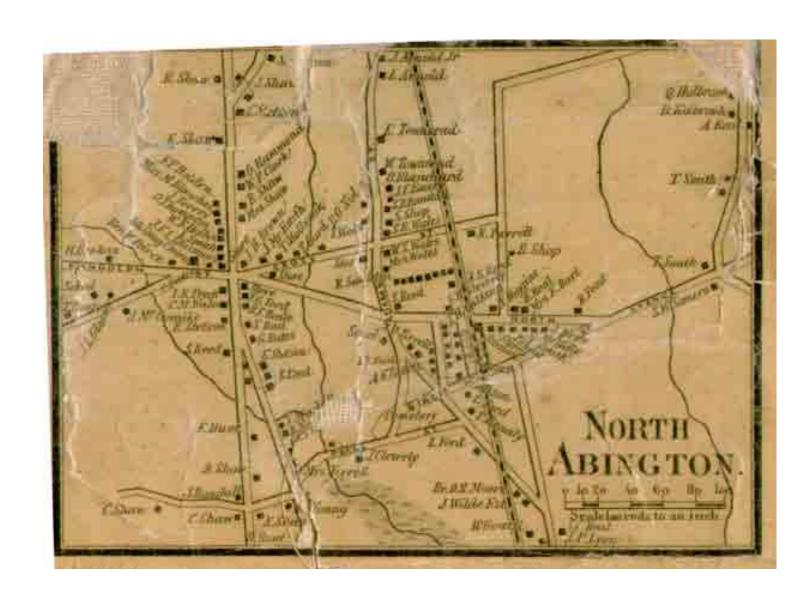
Abington Center



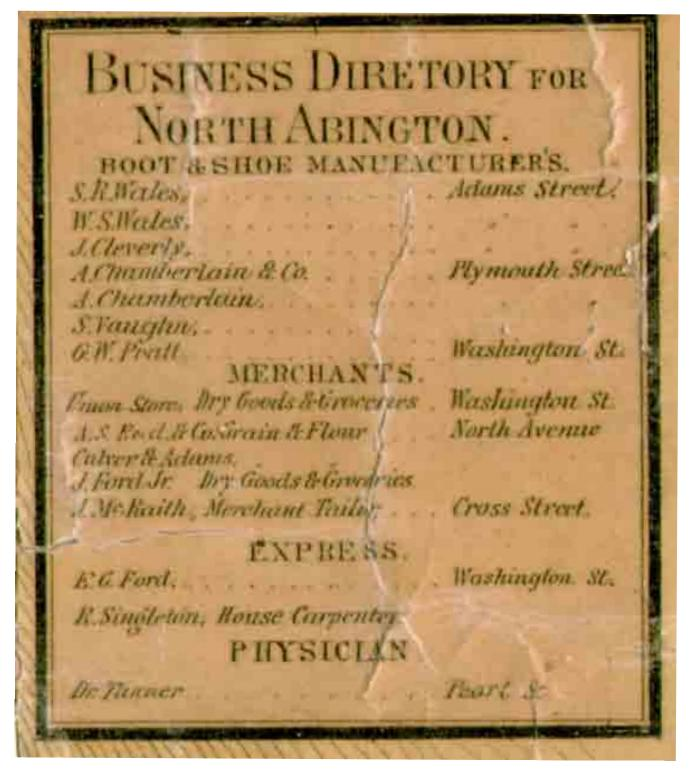
East Abington



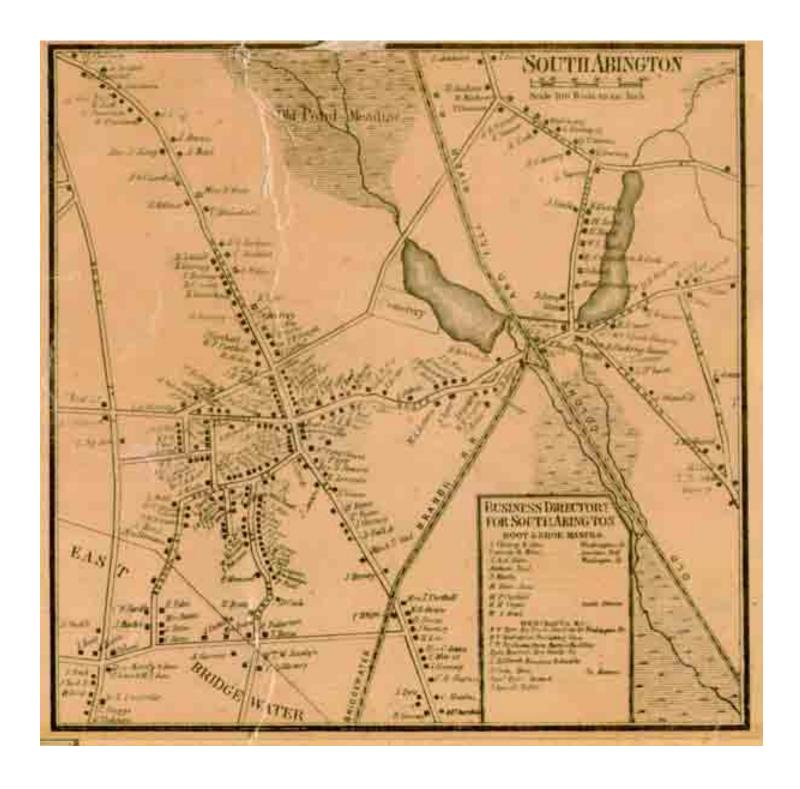
North Abington

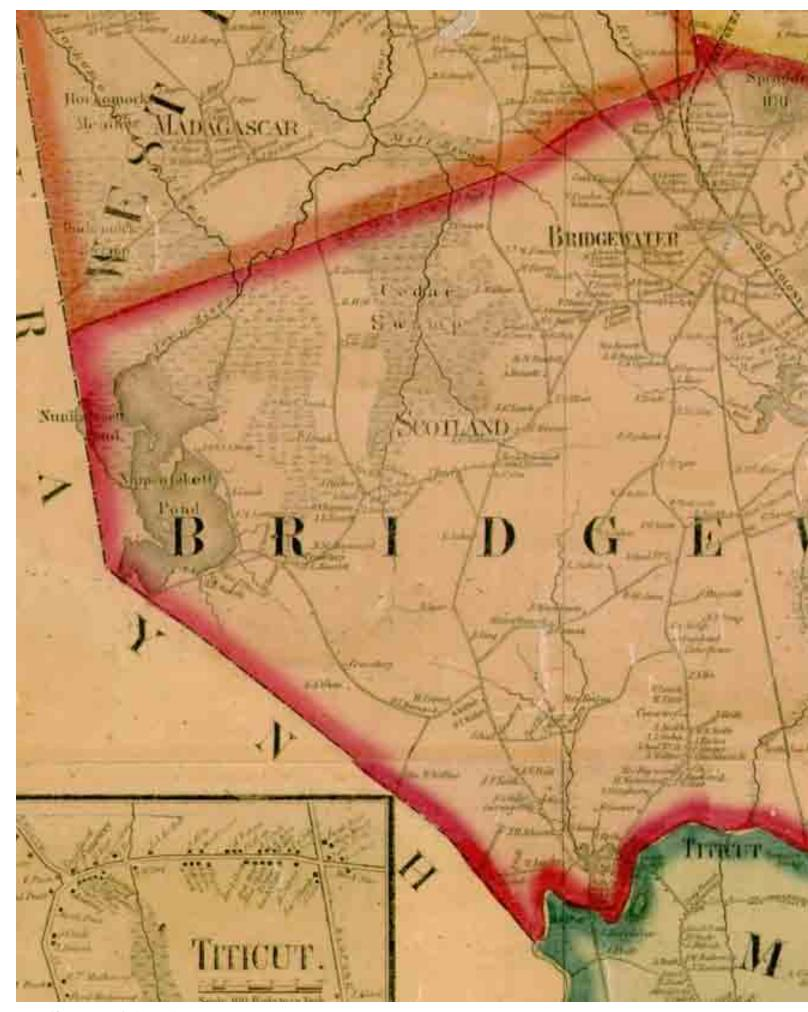


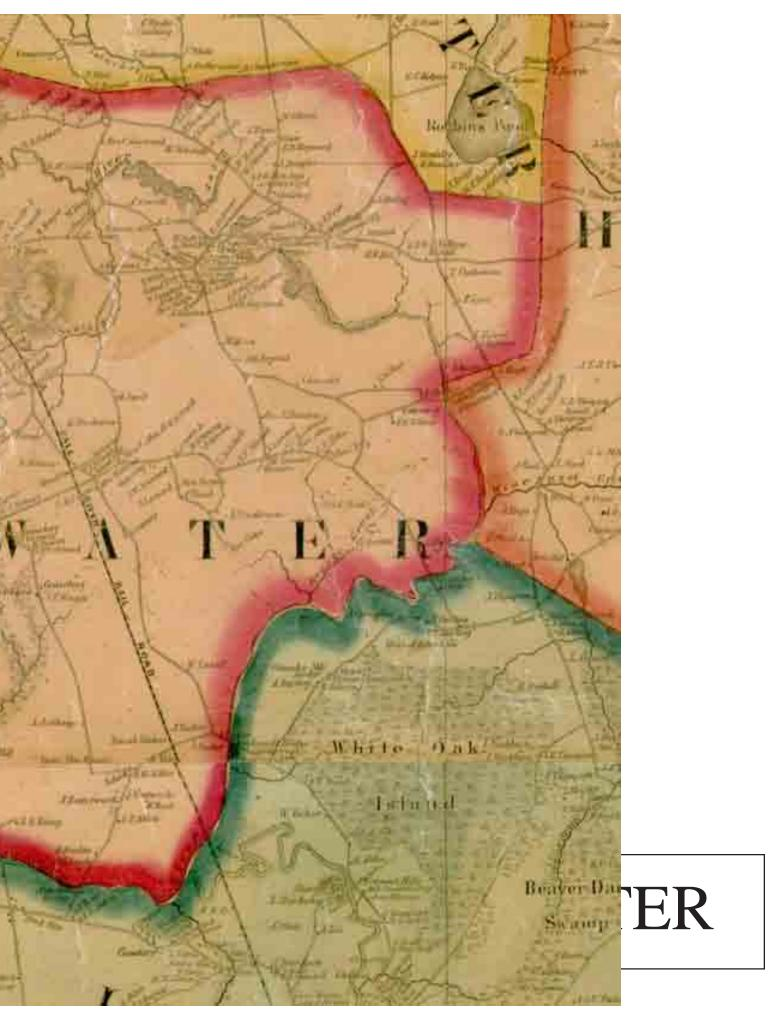
Business Directory for North Abington



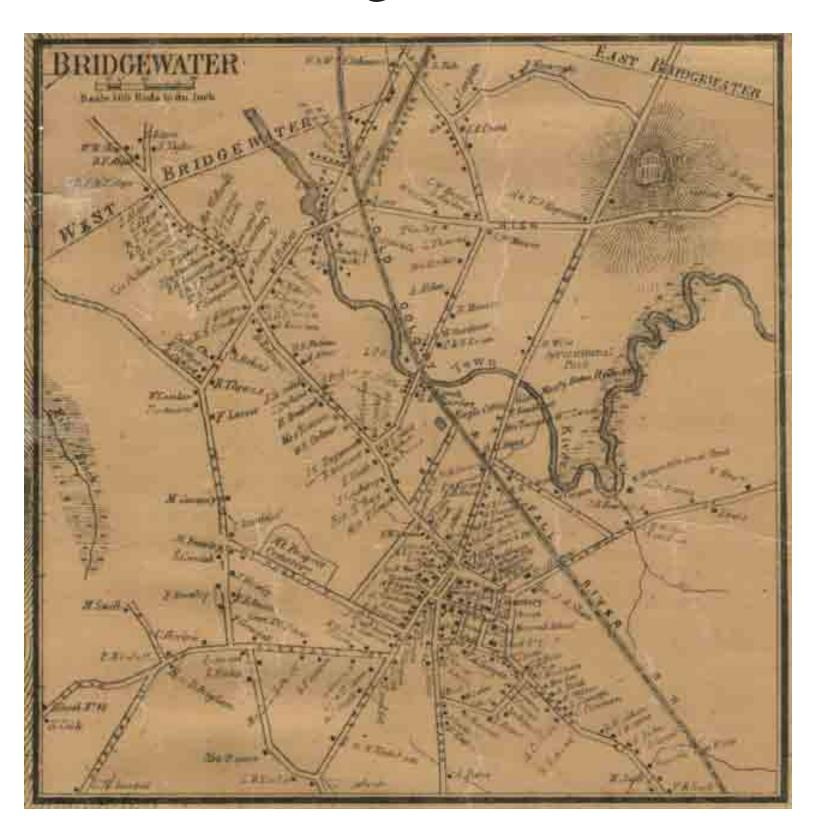
South Abington



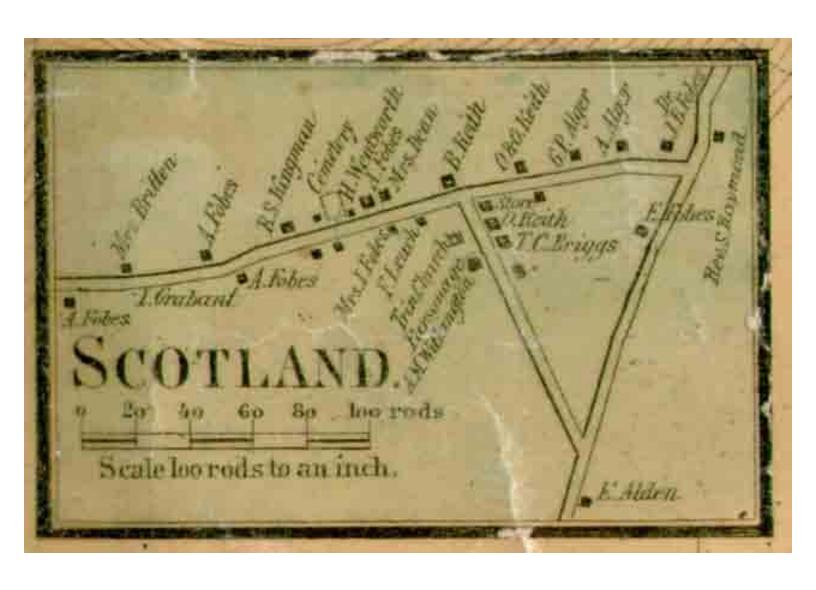




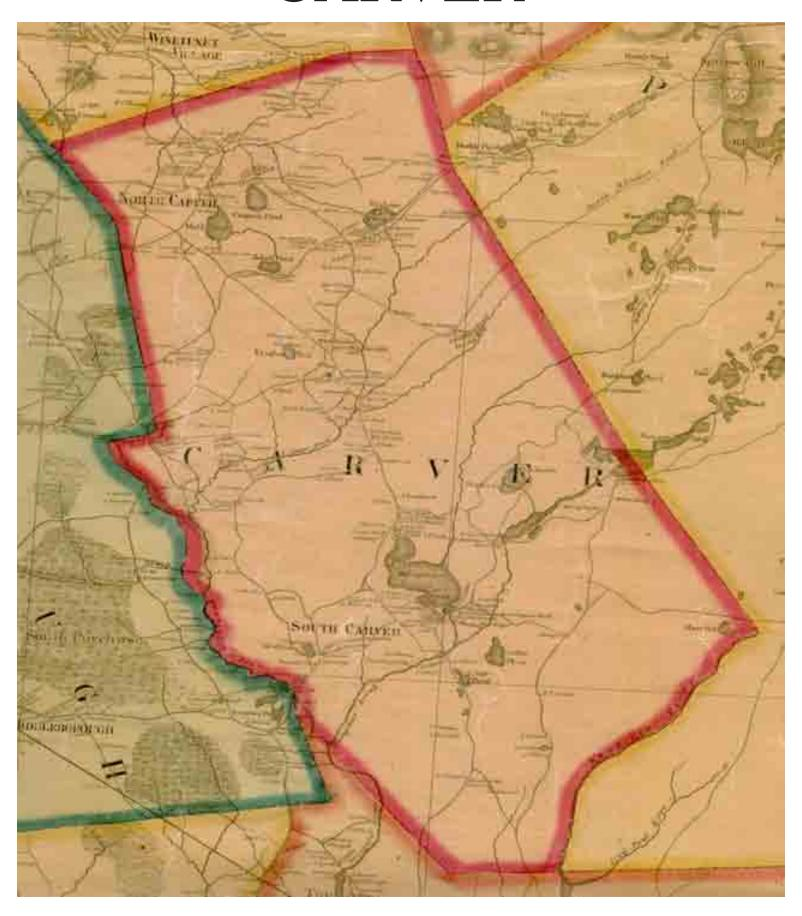
Bridgewater



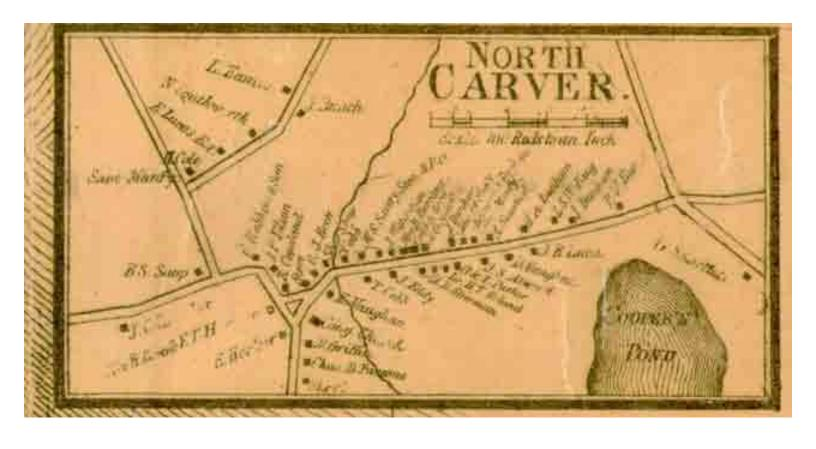
Scotland



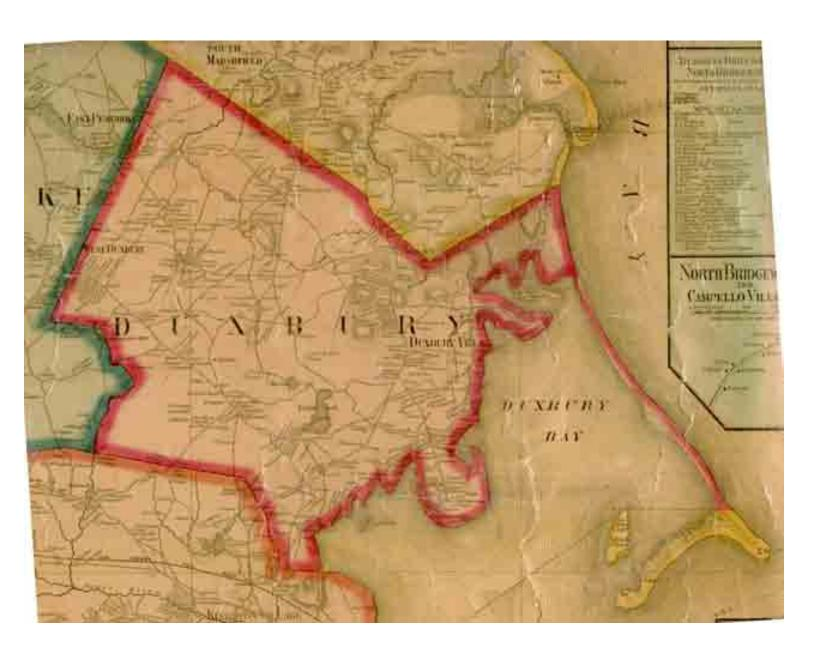
CARVER



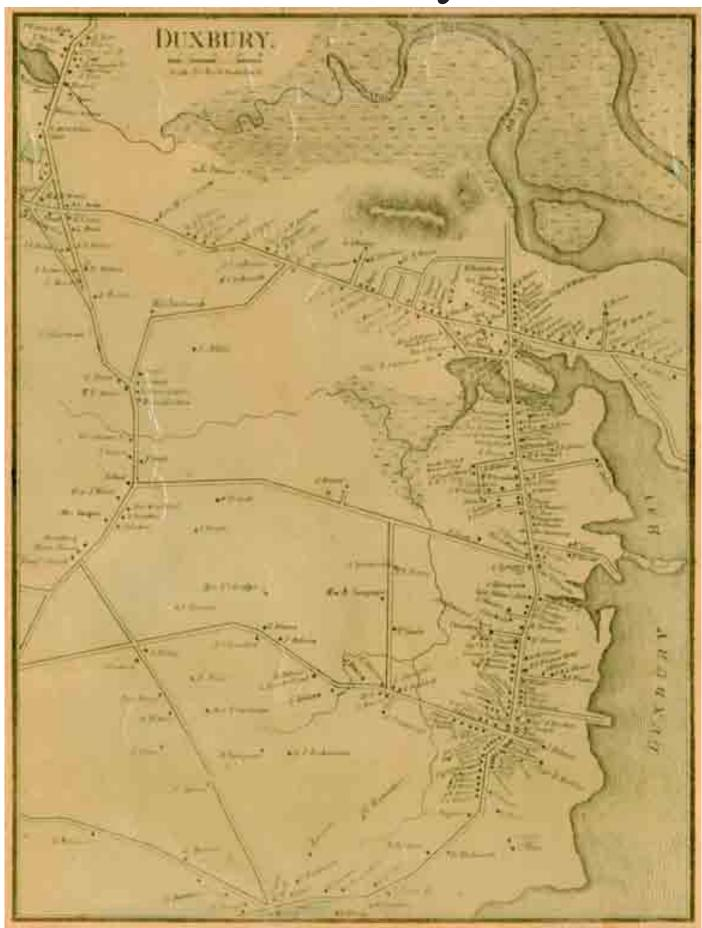
North Carver



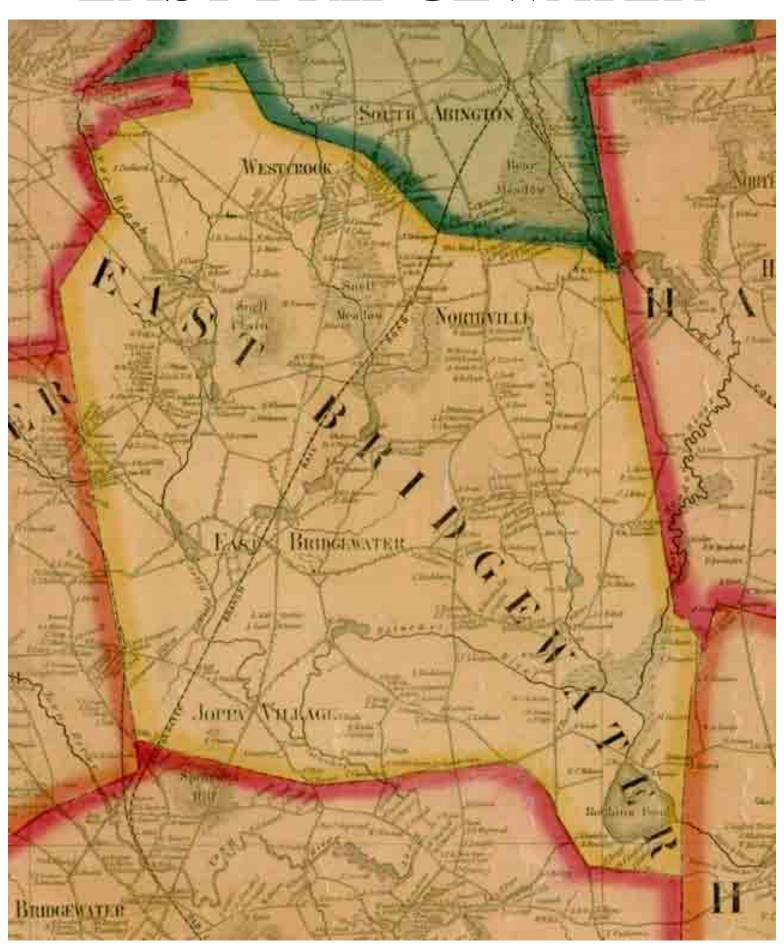
DUXBURY



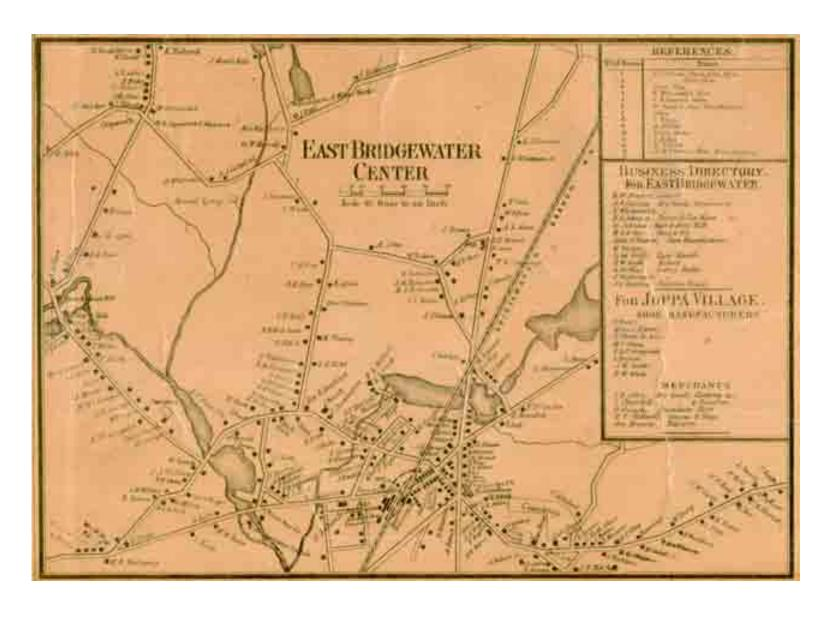
Duxbury



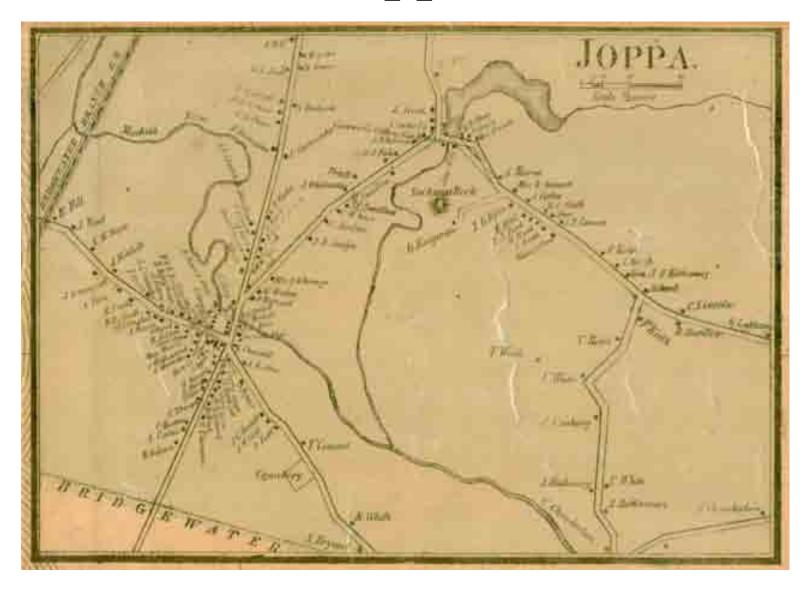
EAST BRIDGEWATER



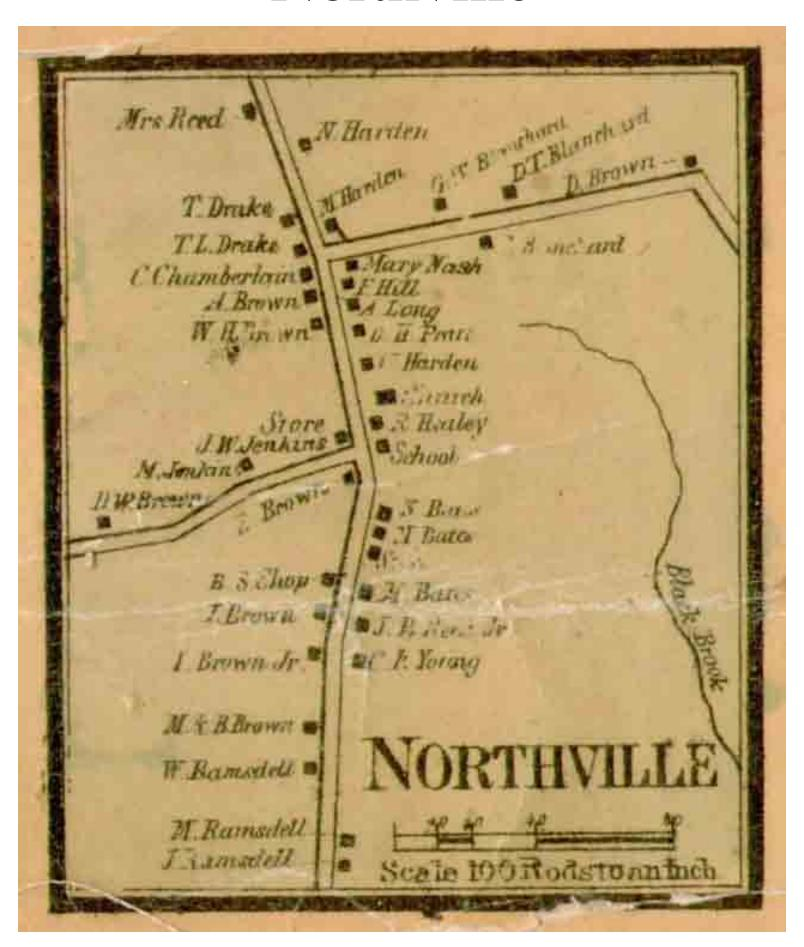
East Bridgewater Center



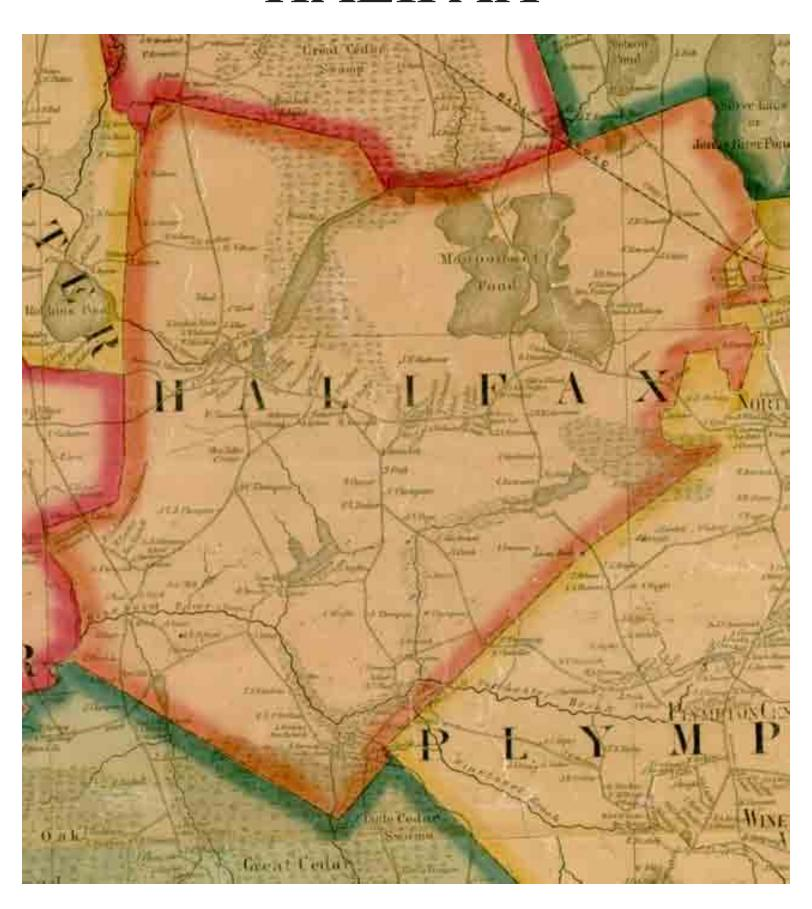
Joppa



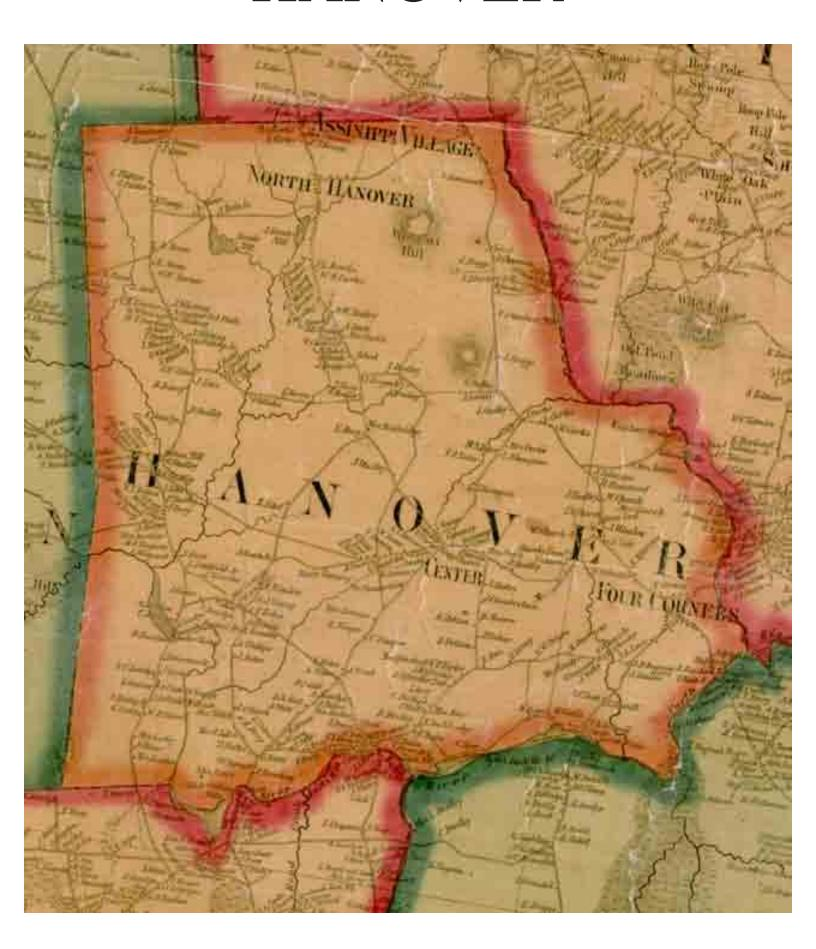
Northville



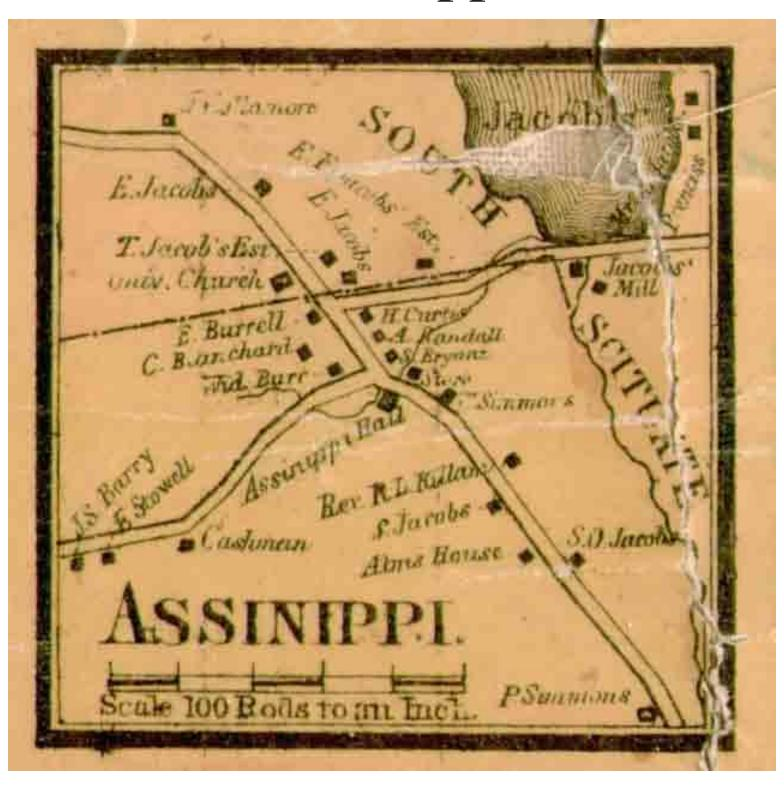
HALIFAX



HANOVER



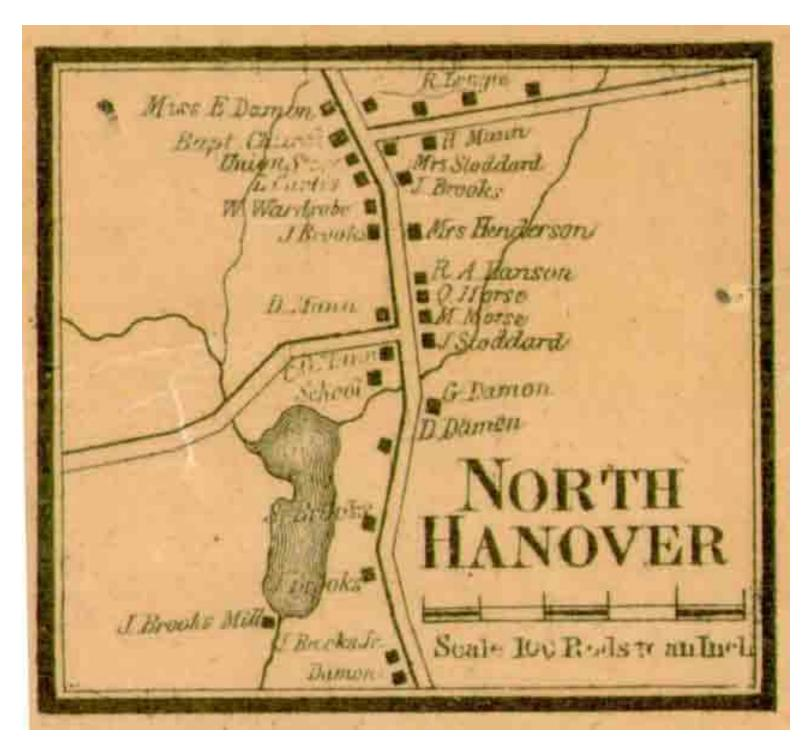
Assinippi



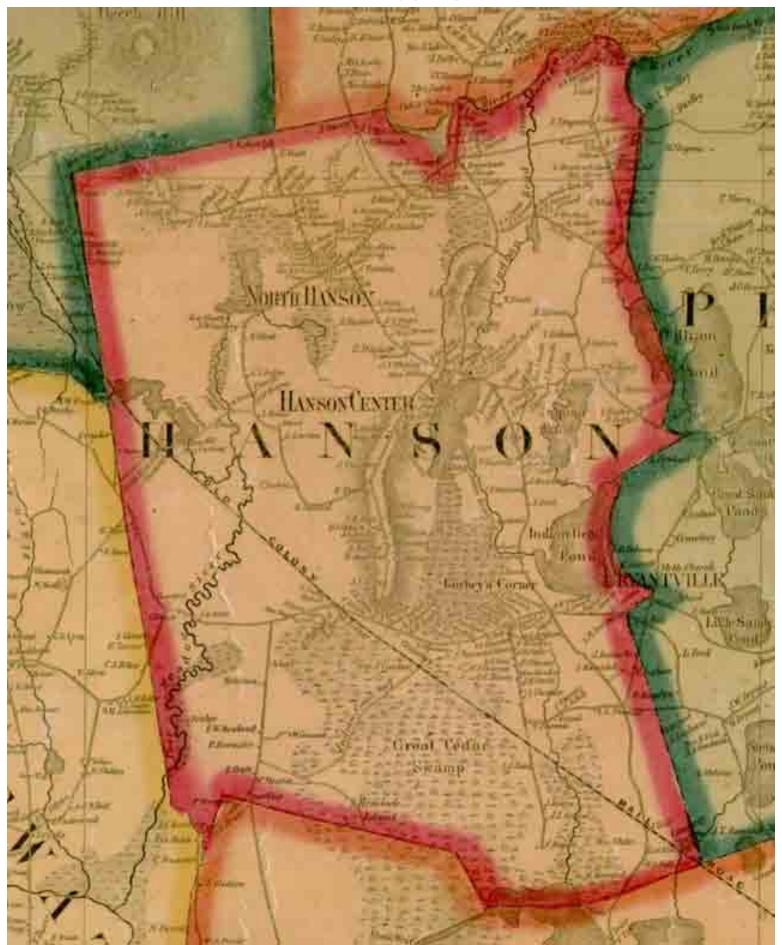
Hanover Four Corners



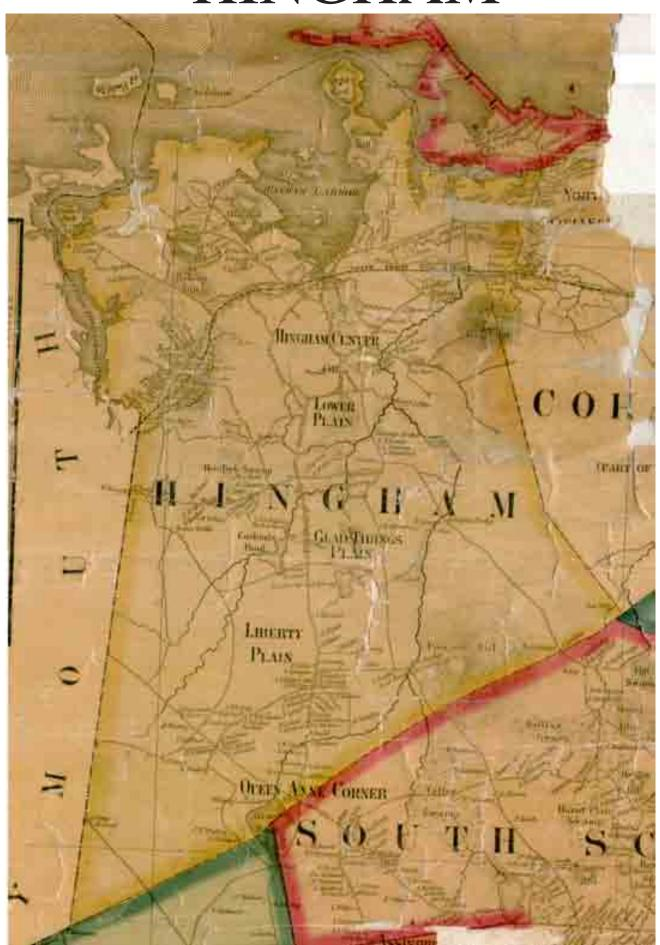
North Hanover




HANSON



HINGHAM

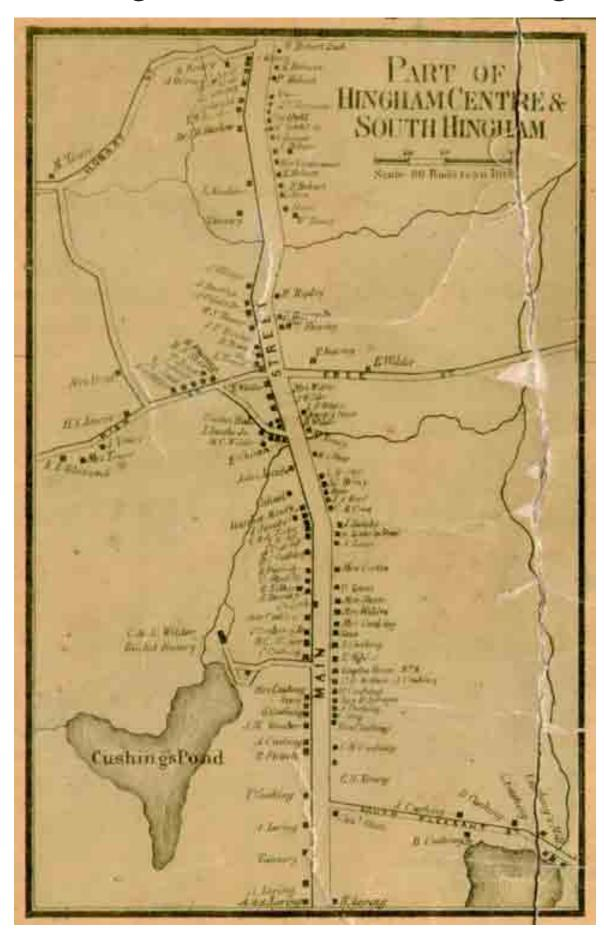




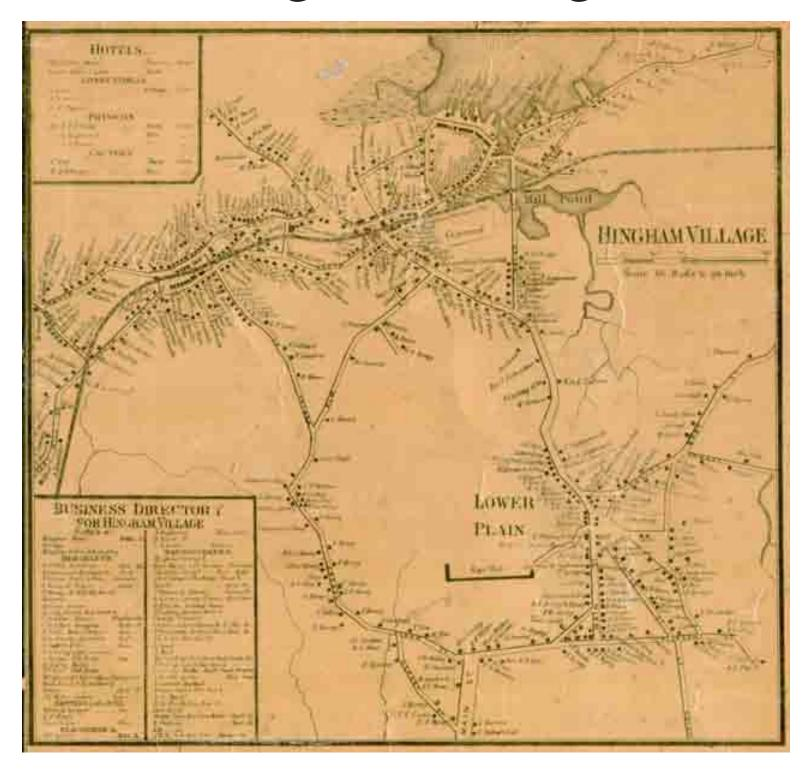
Cohasset

(not part of Plymouth County, but included on the 1857 map)

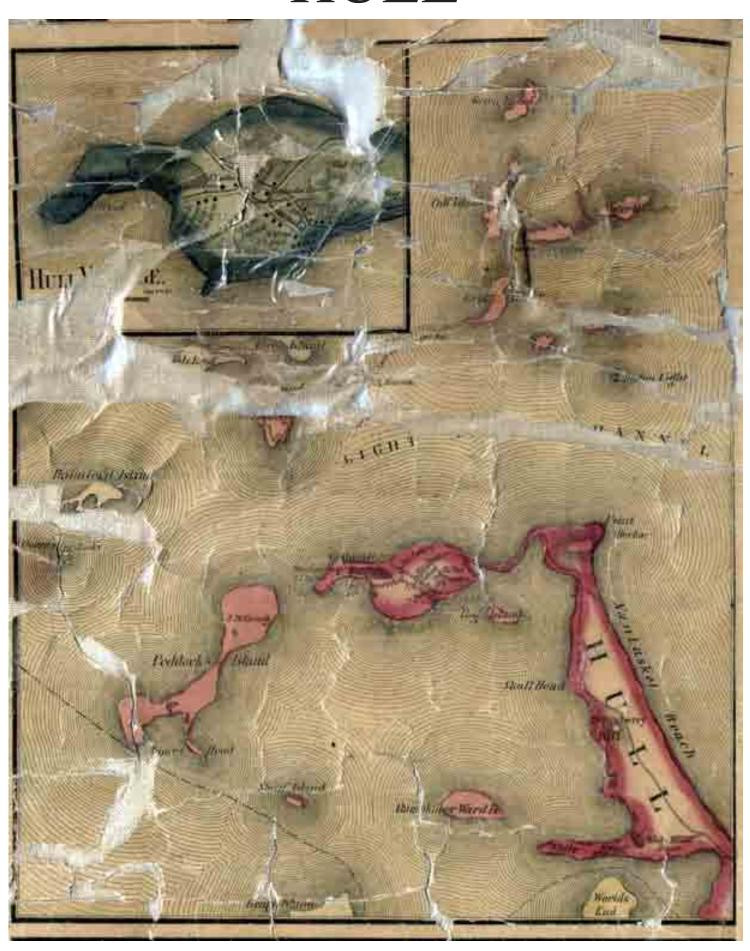
Part of Hingham Center & South Hingham



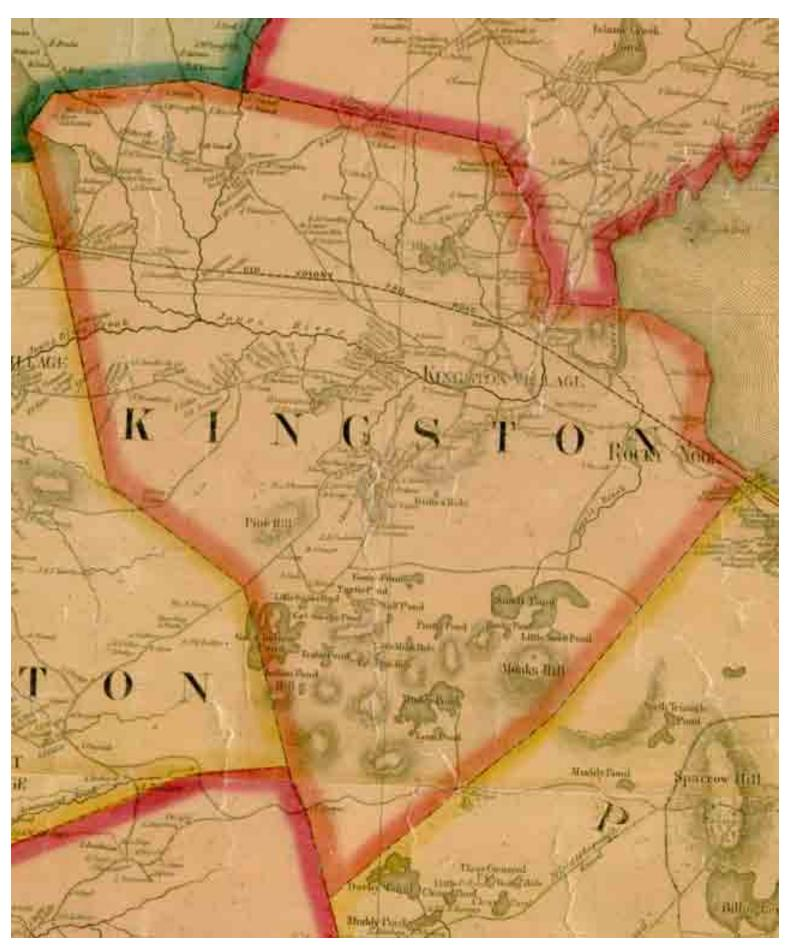
Hingham Village



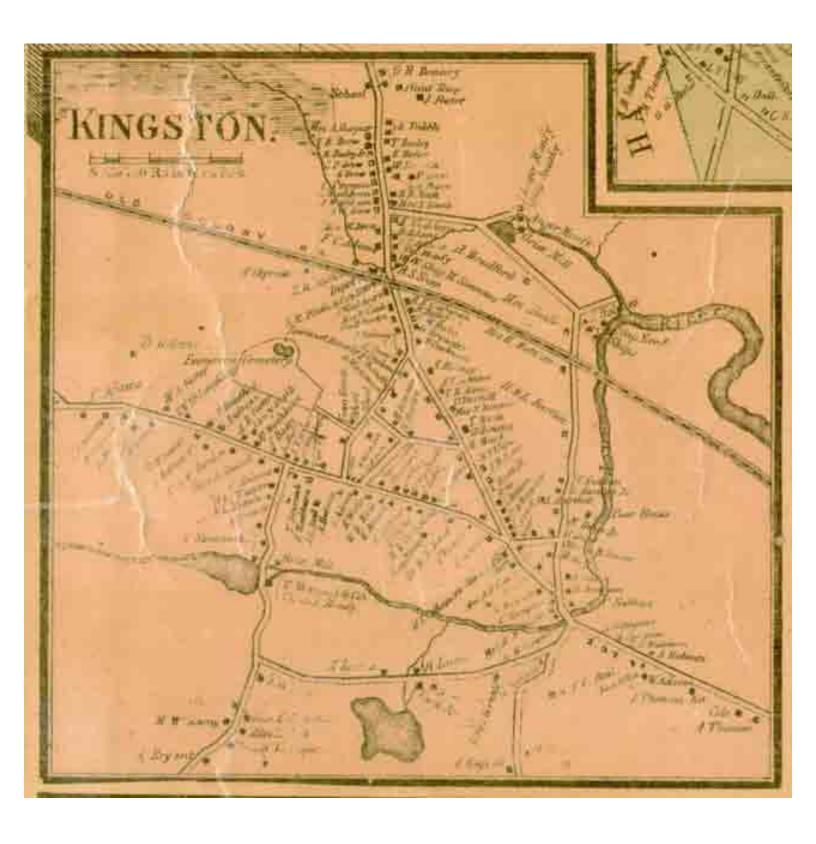
HULL



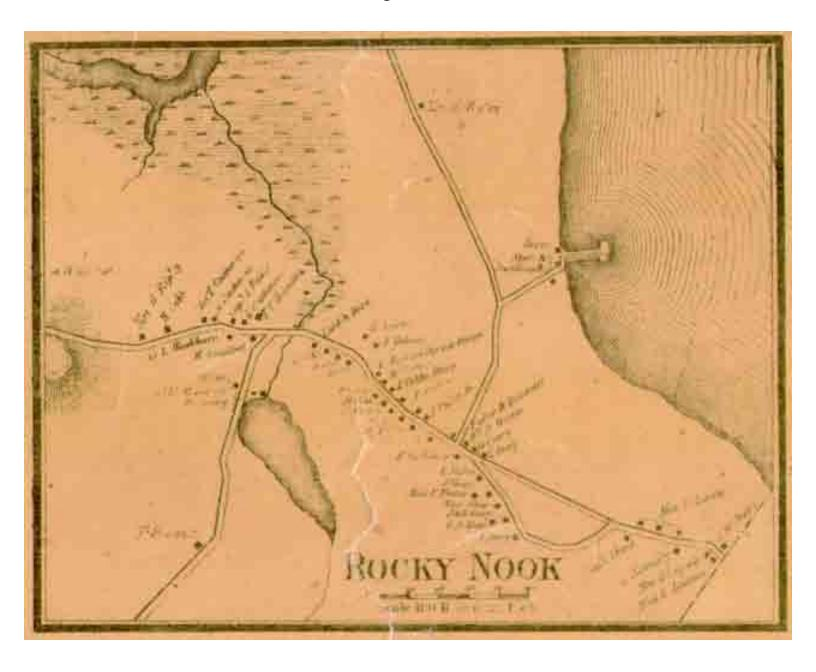
KINGSTON



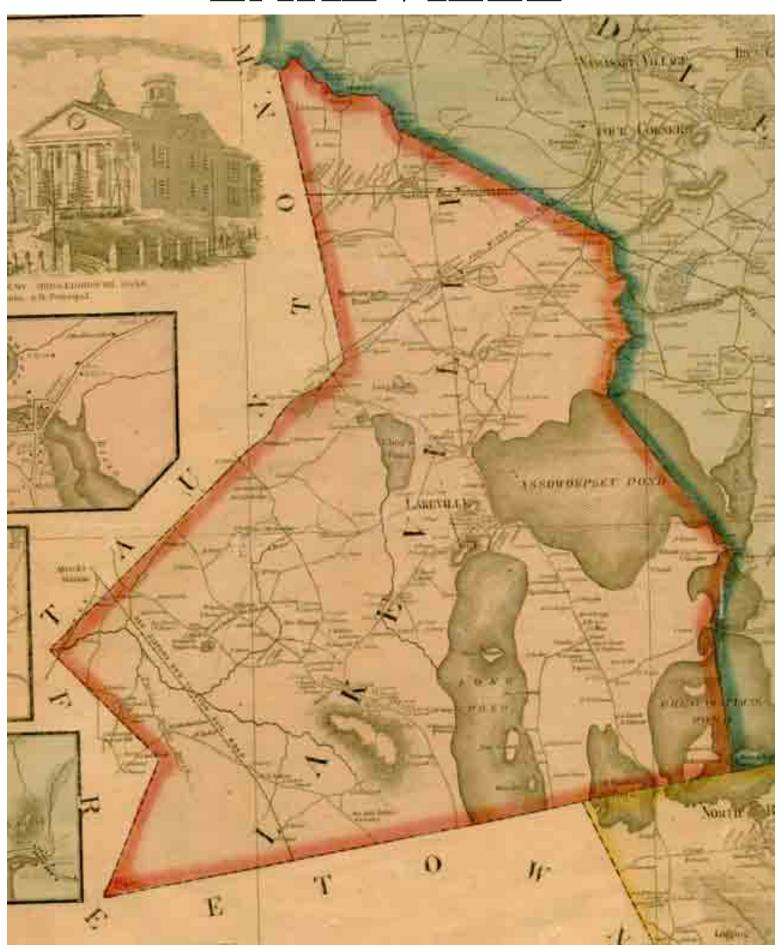
Kingston



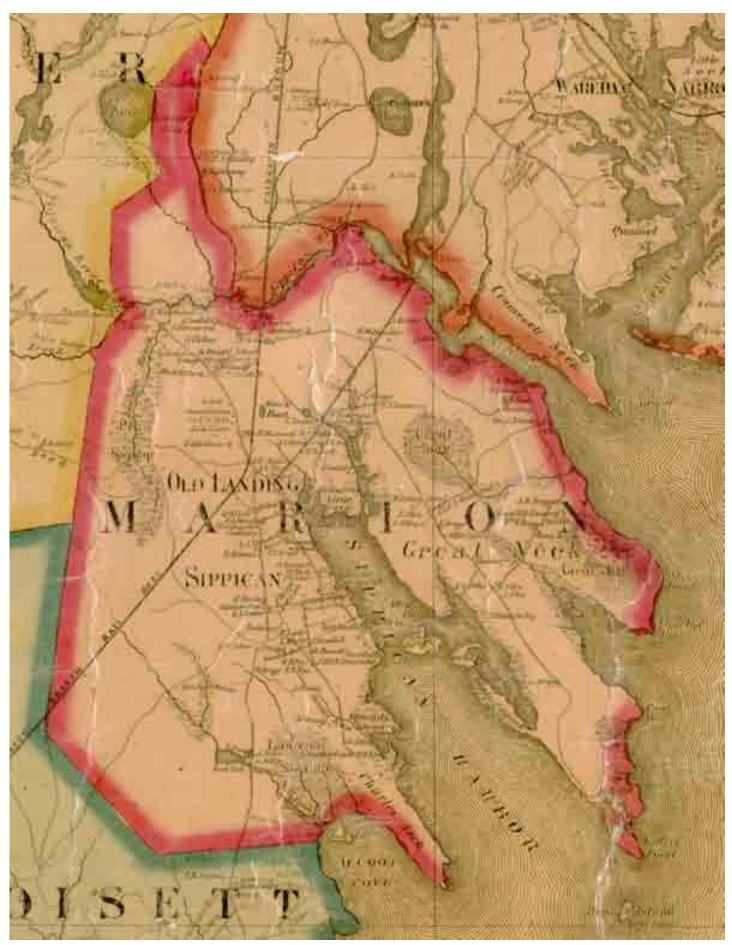
Rocky Nook



LAKEVILLE



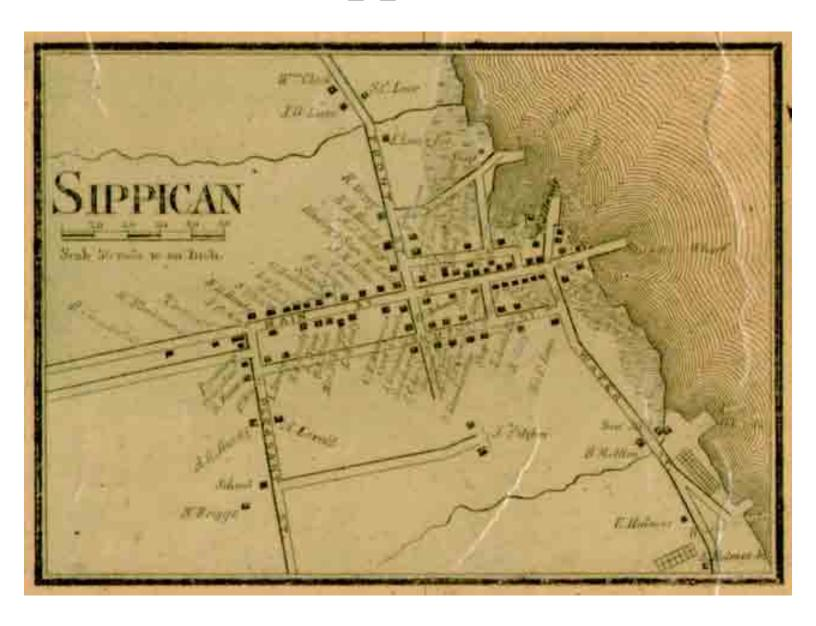
MARION



Old Landing



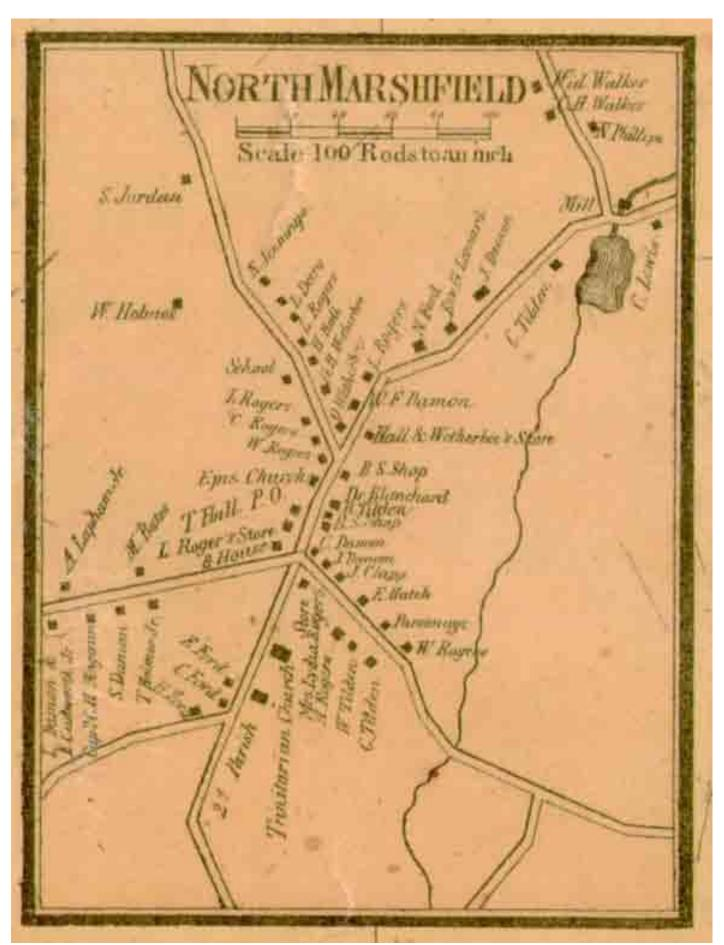
Sippican



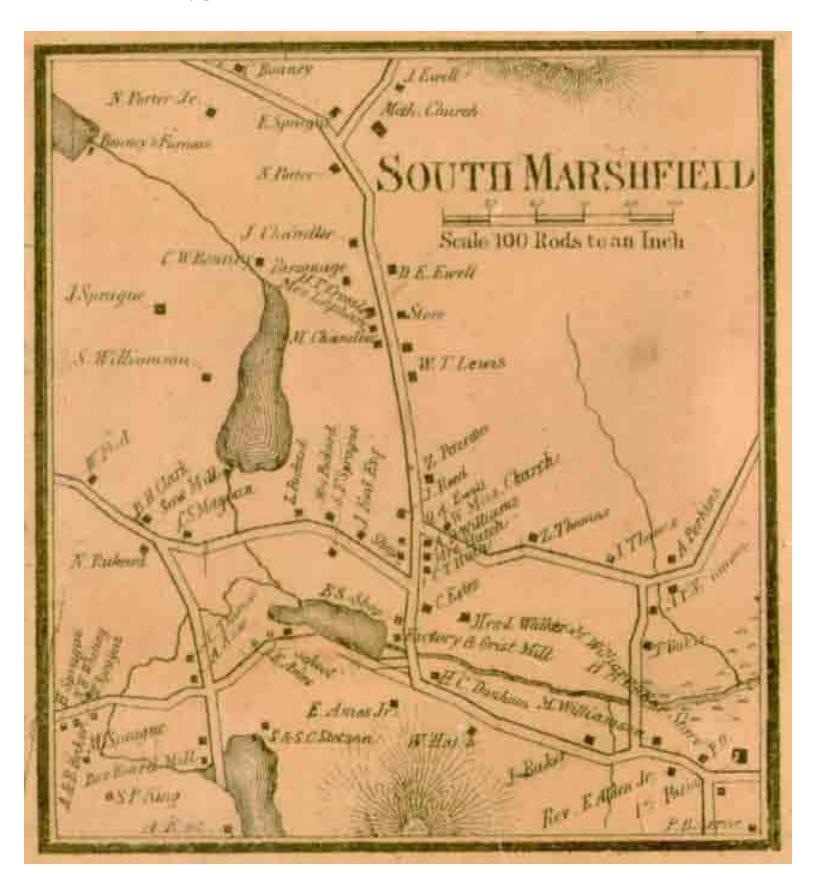
MARSHFIELD



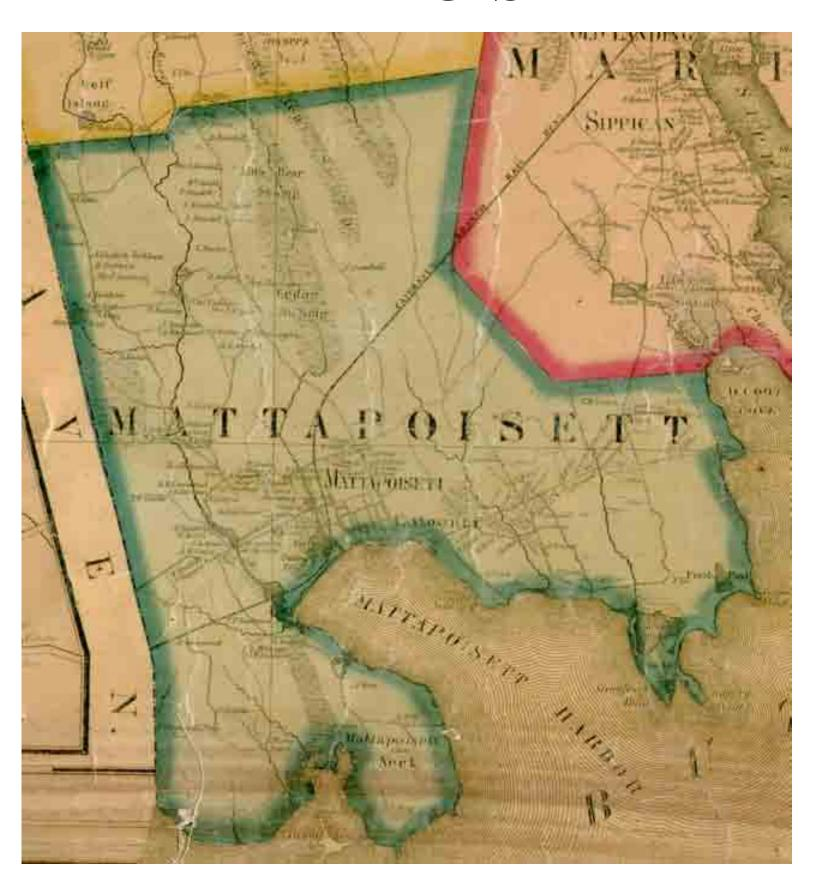
North Marshfield



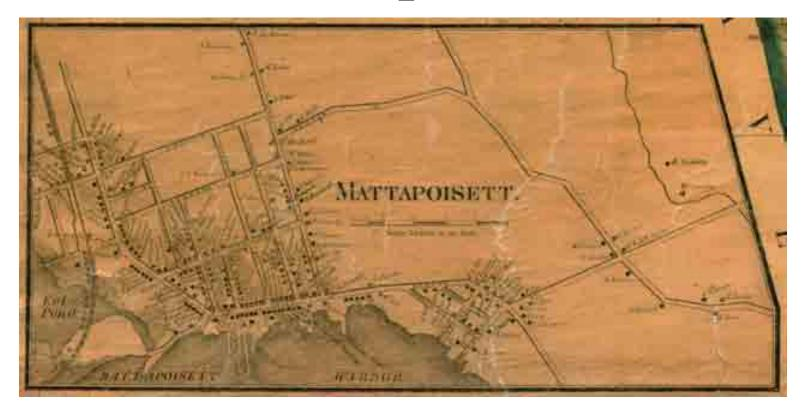
South Marshfield



MATTAPOISETT



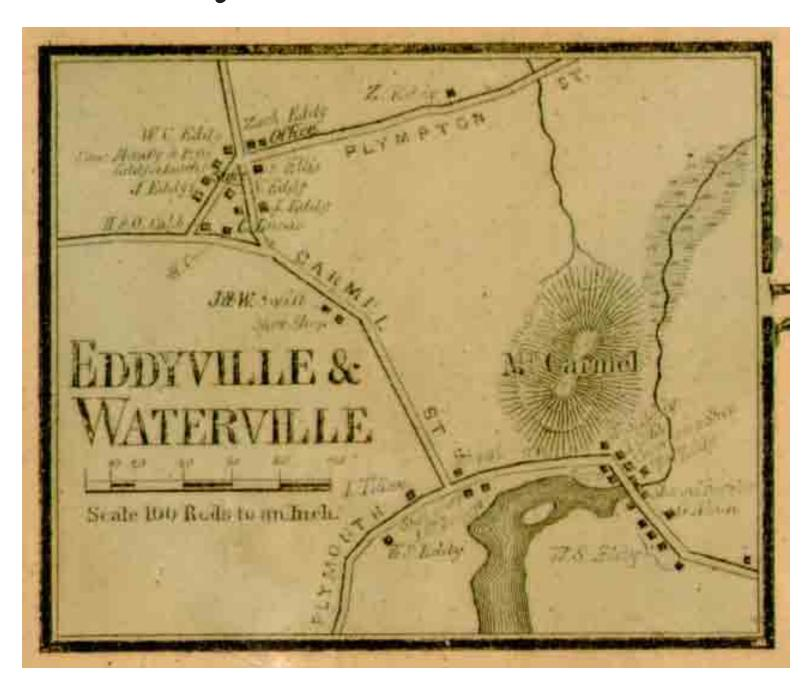
Mattapoisett



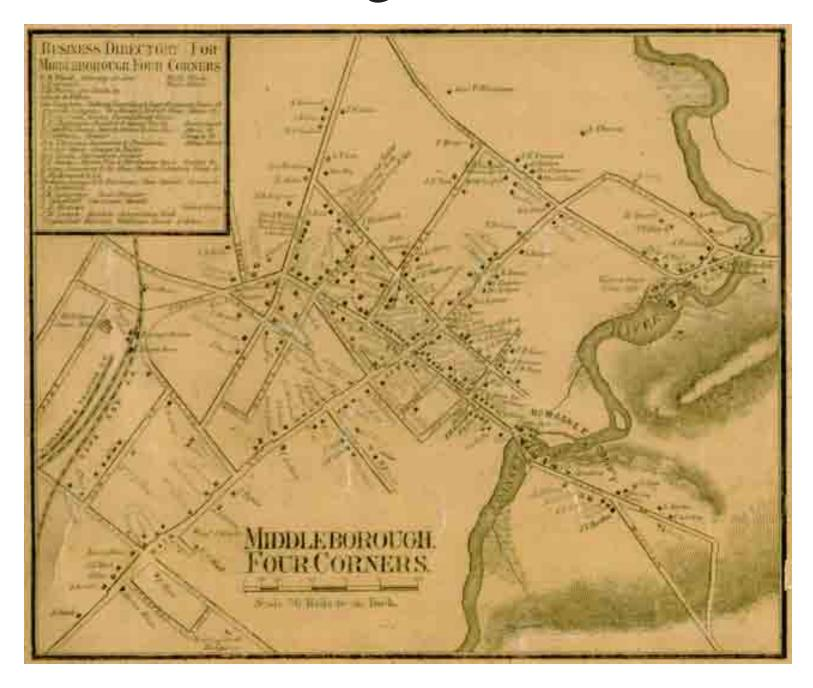
MIDDLEBOROUGH



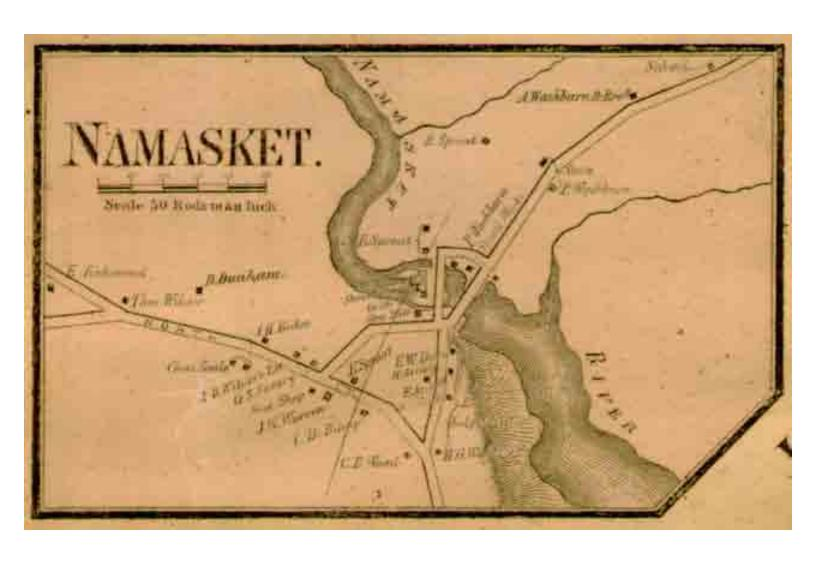
Eddyville & Waterville



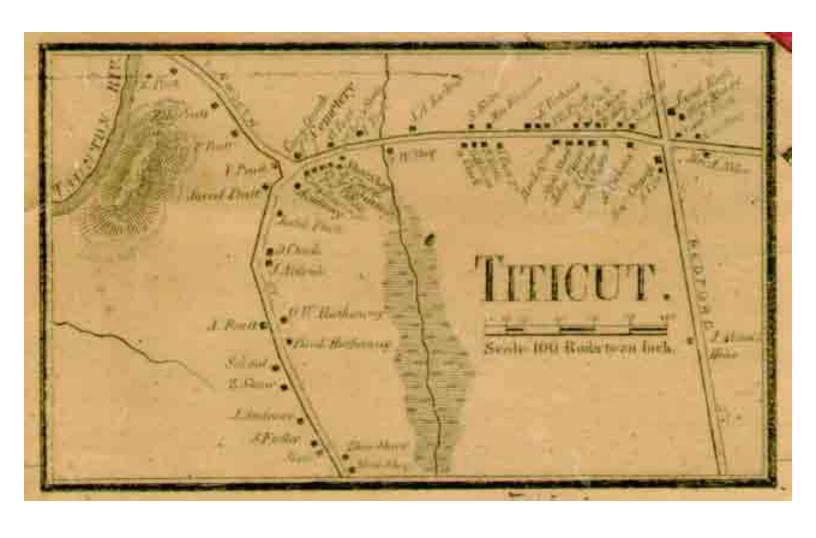
Middleborough Four Corners



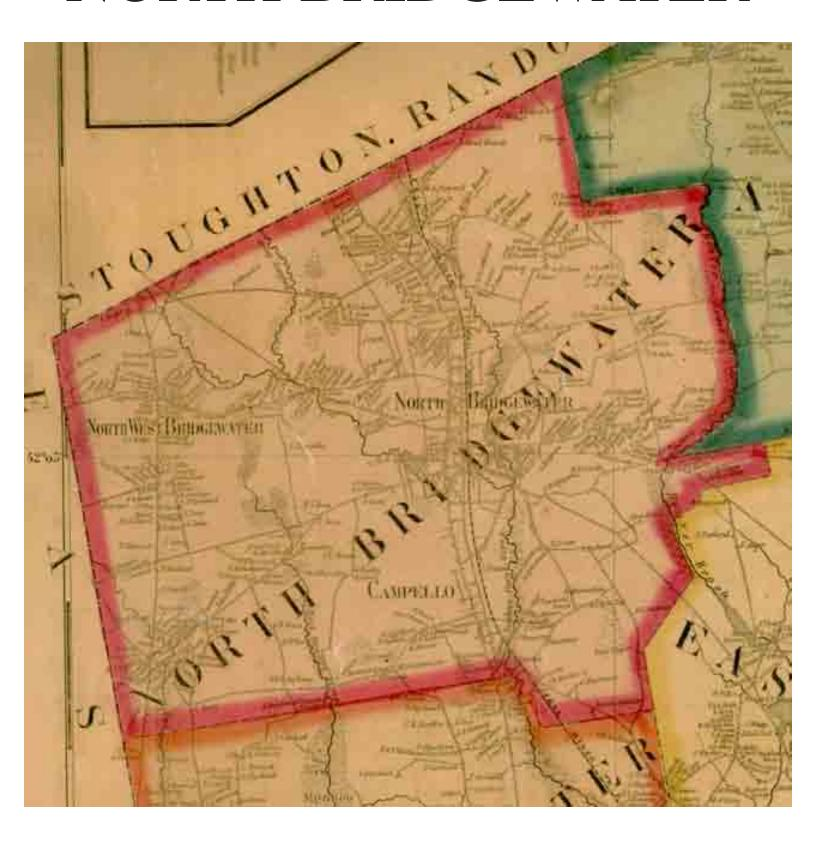
Namasket



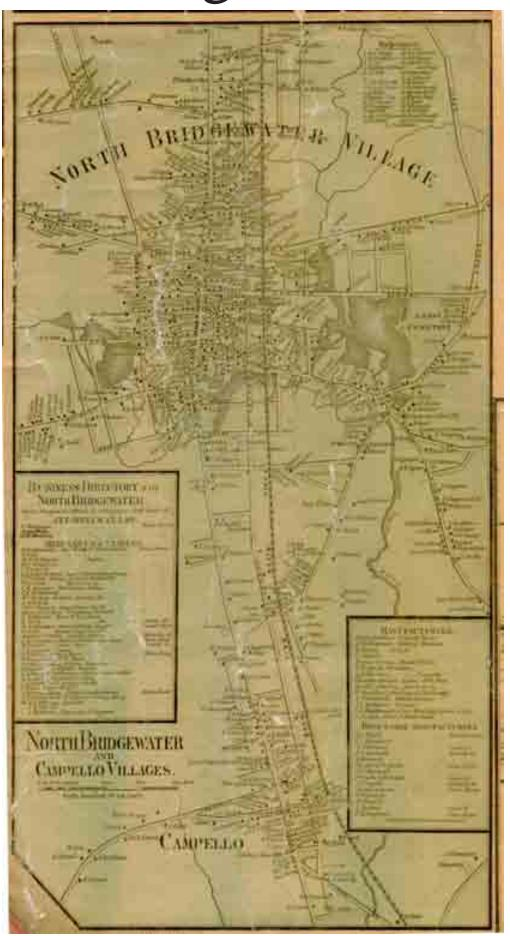
Titicut



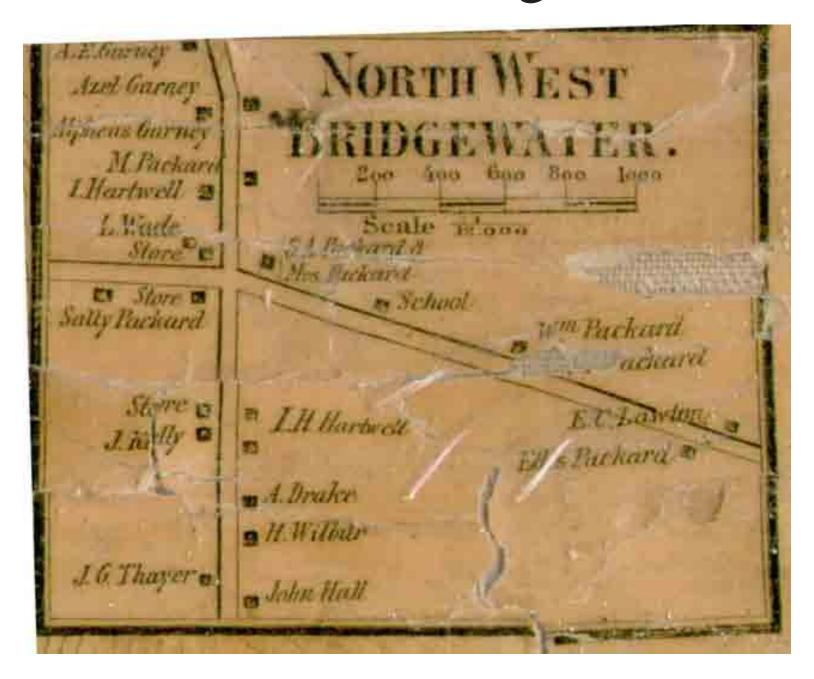
NORTH BRIDGEWATER



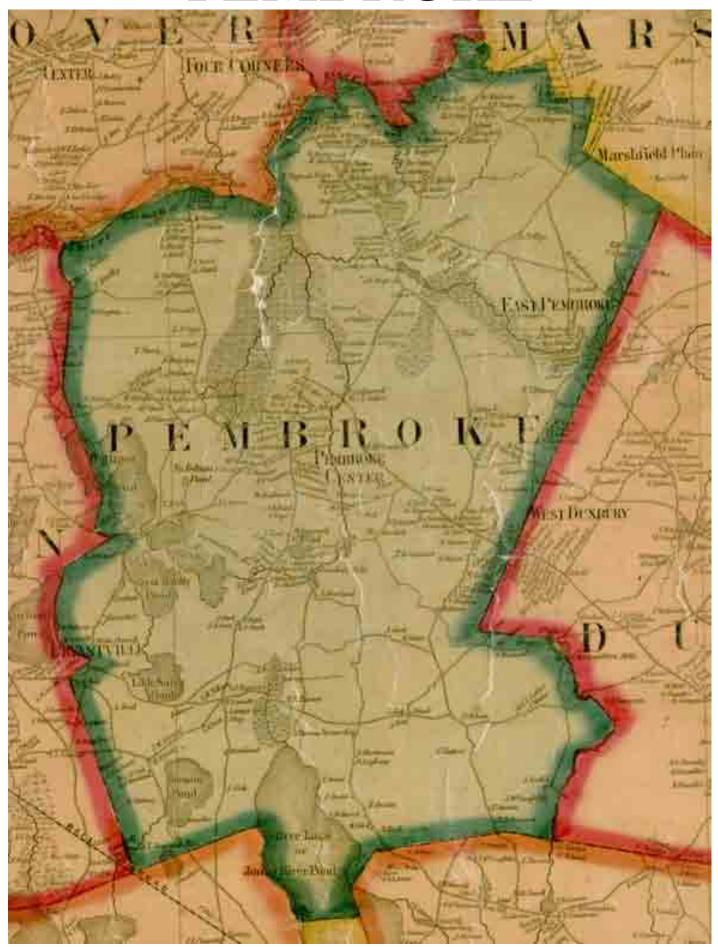
North Bridgewater Village



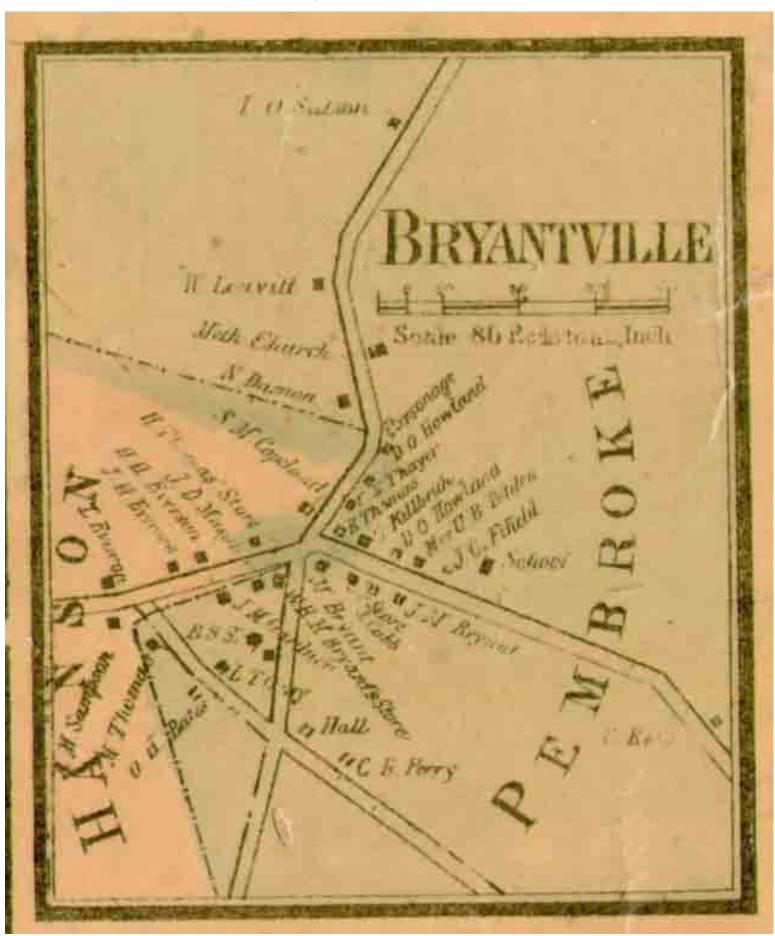
North West Bridgewater



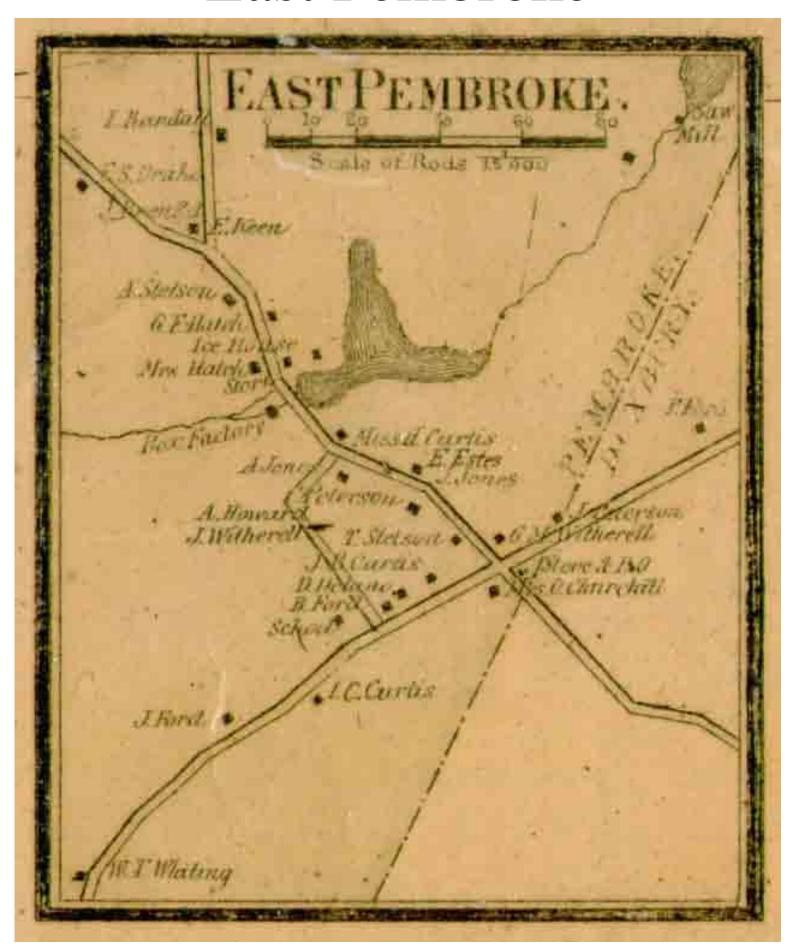
PEMBROKE



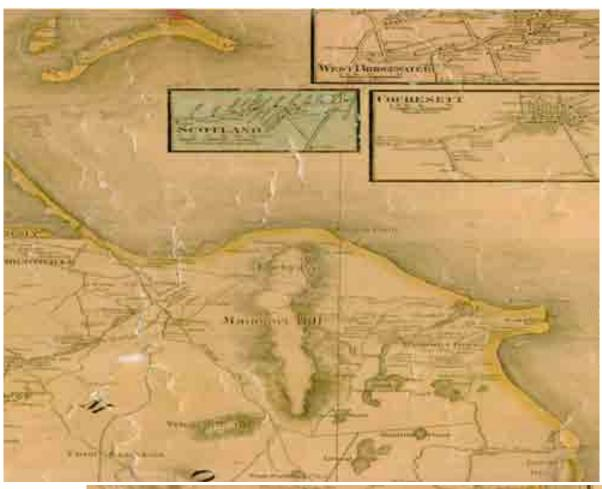
Bryantville

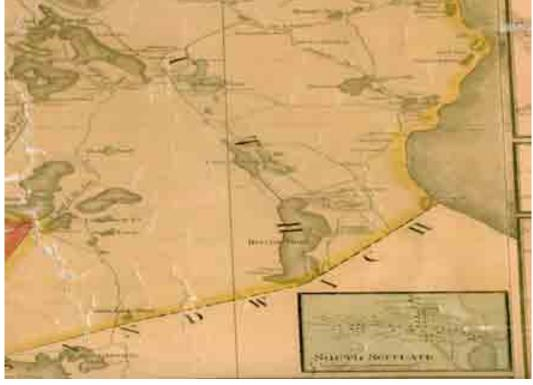


East Pembroke

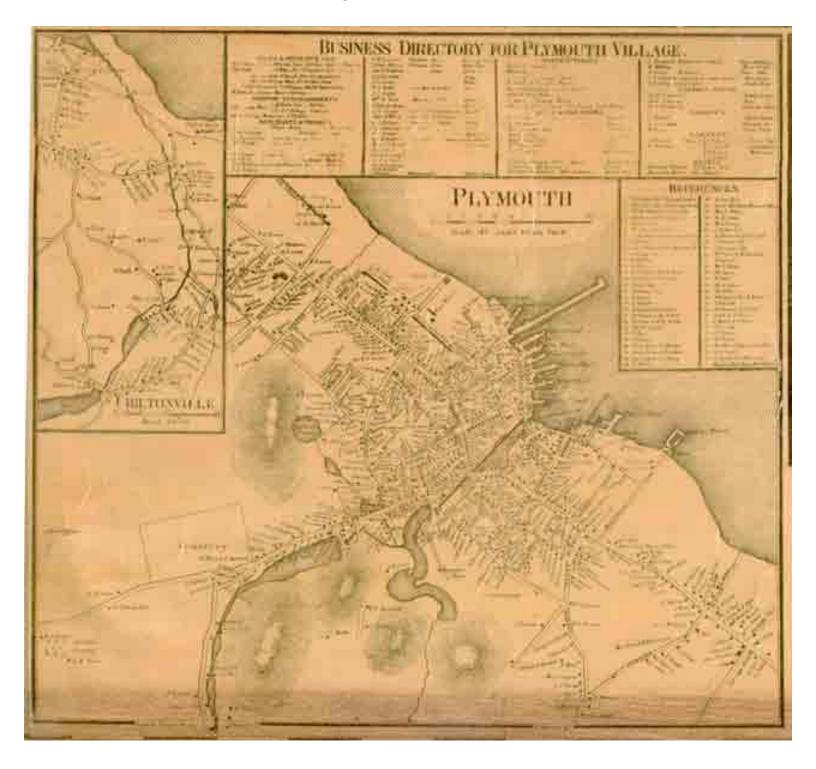


PLYMOUTH

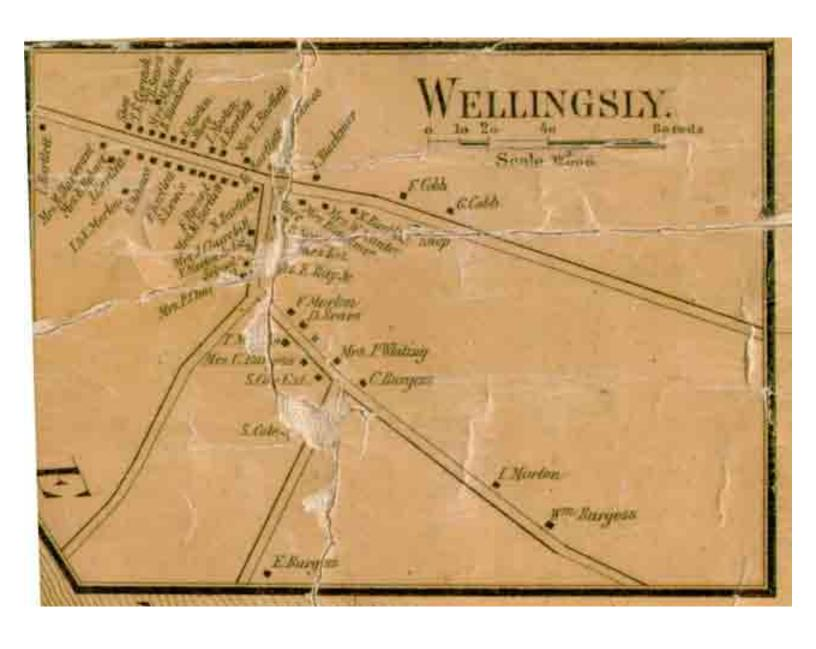




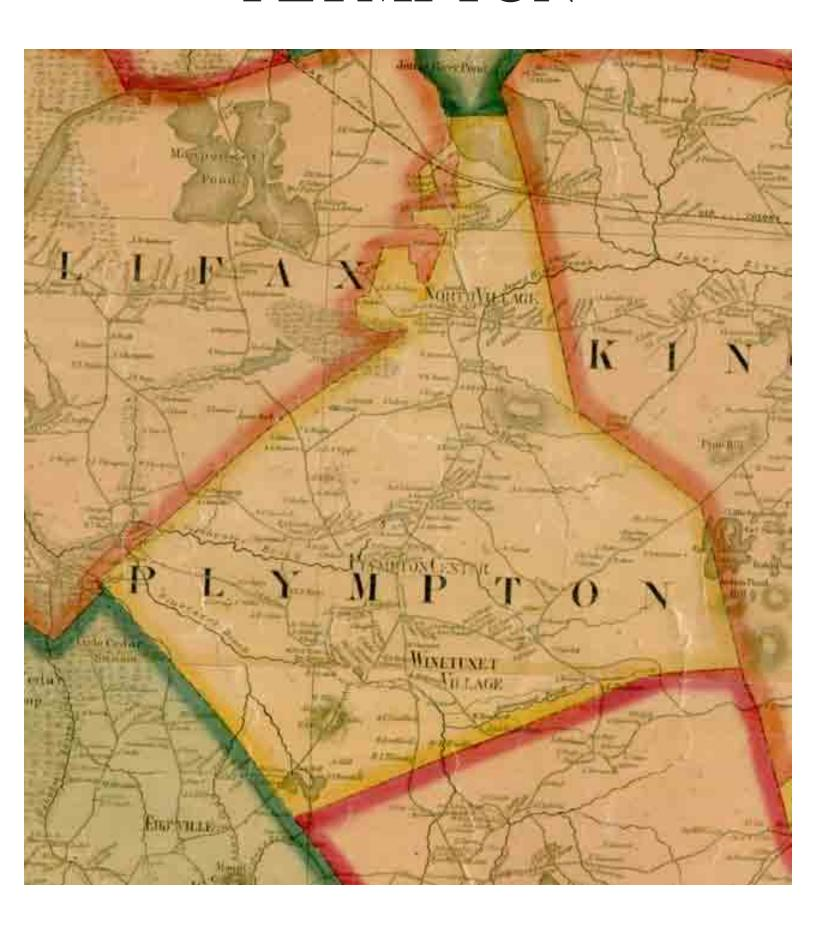
Plymouth



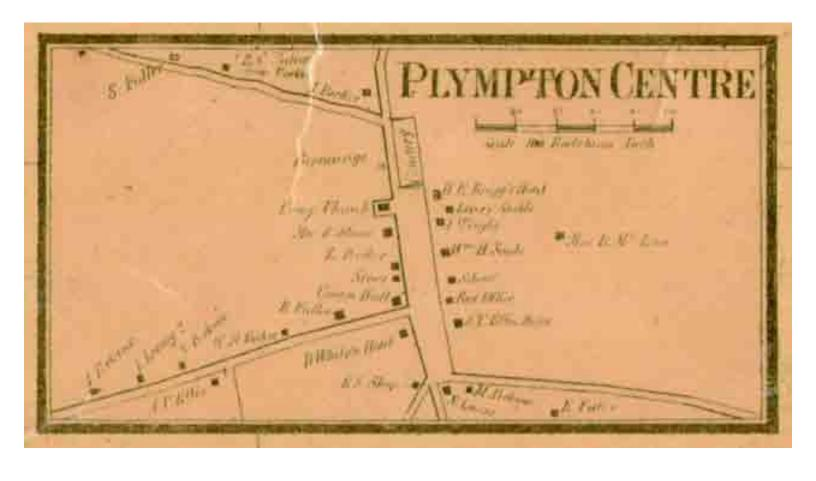
Wellingsly



PLYMPTON



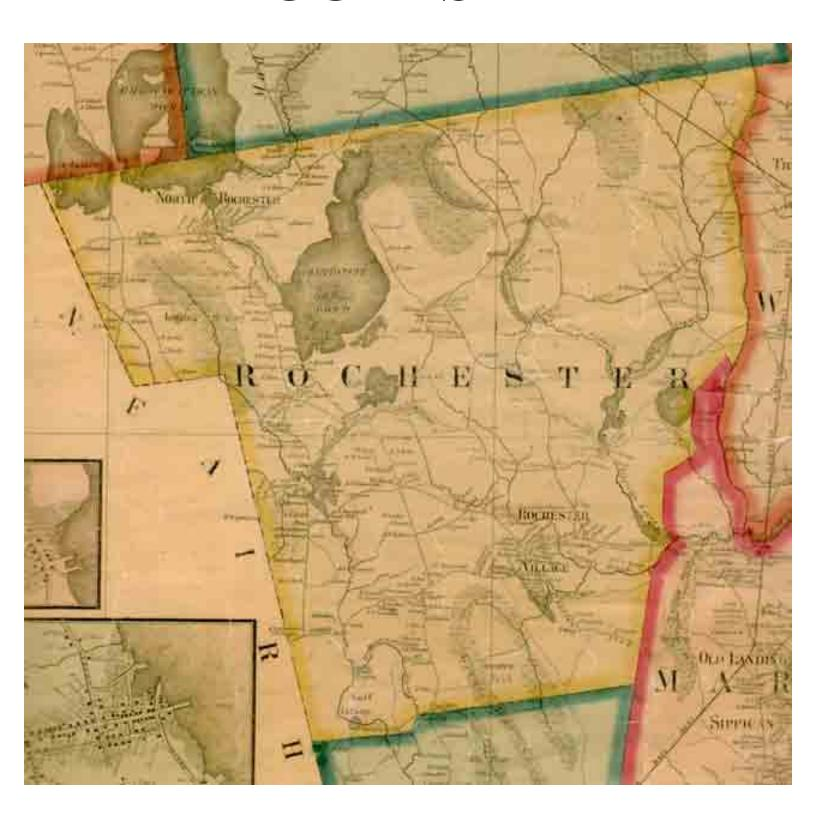
Plympton Centre



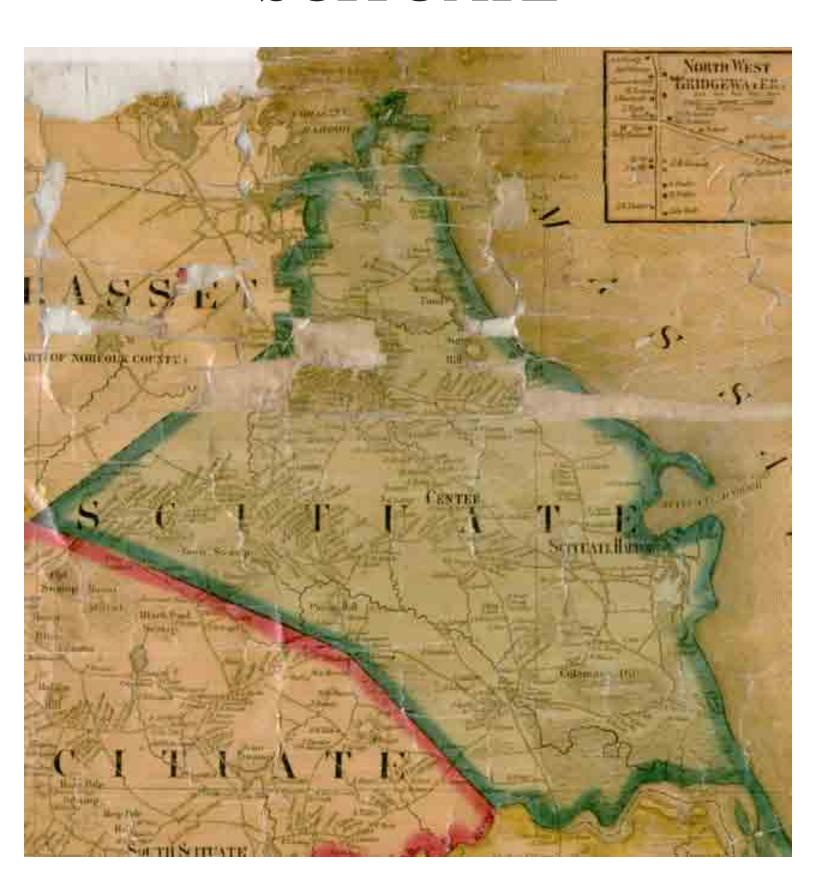
Winetuxet



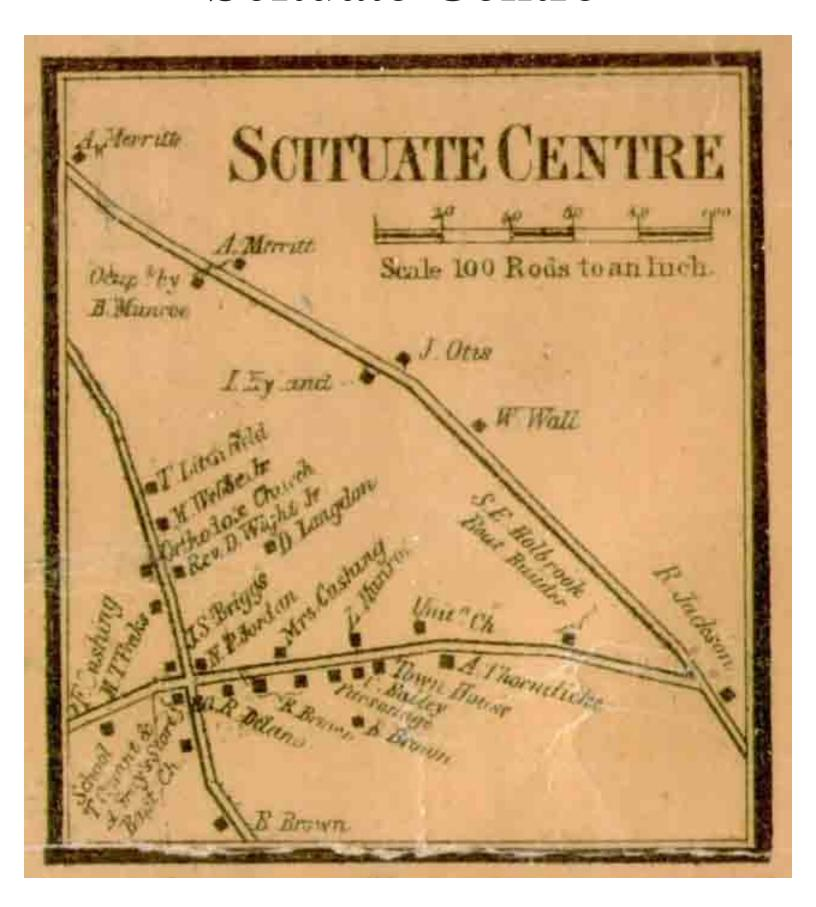
ROCHESTER



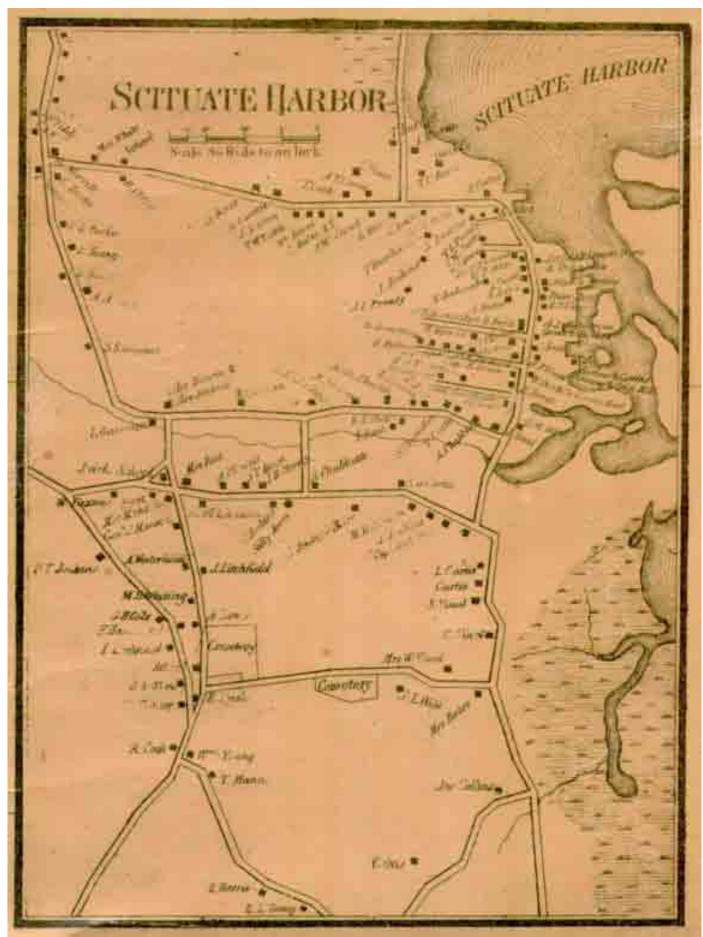
SCITUATE



Scituate Centre



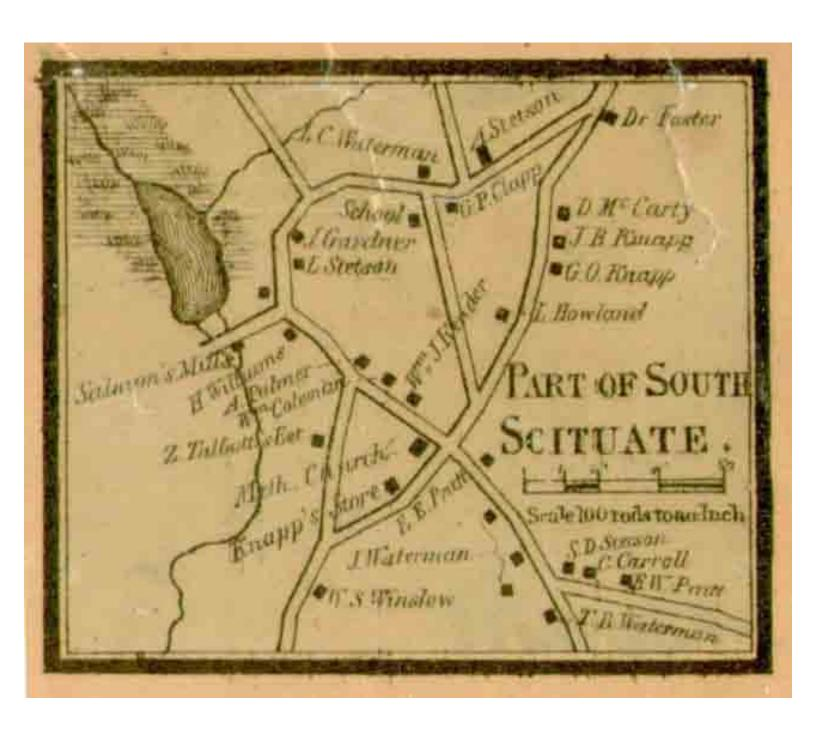
Scituate Harbor



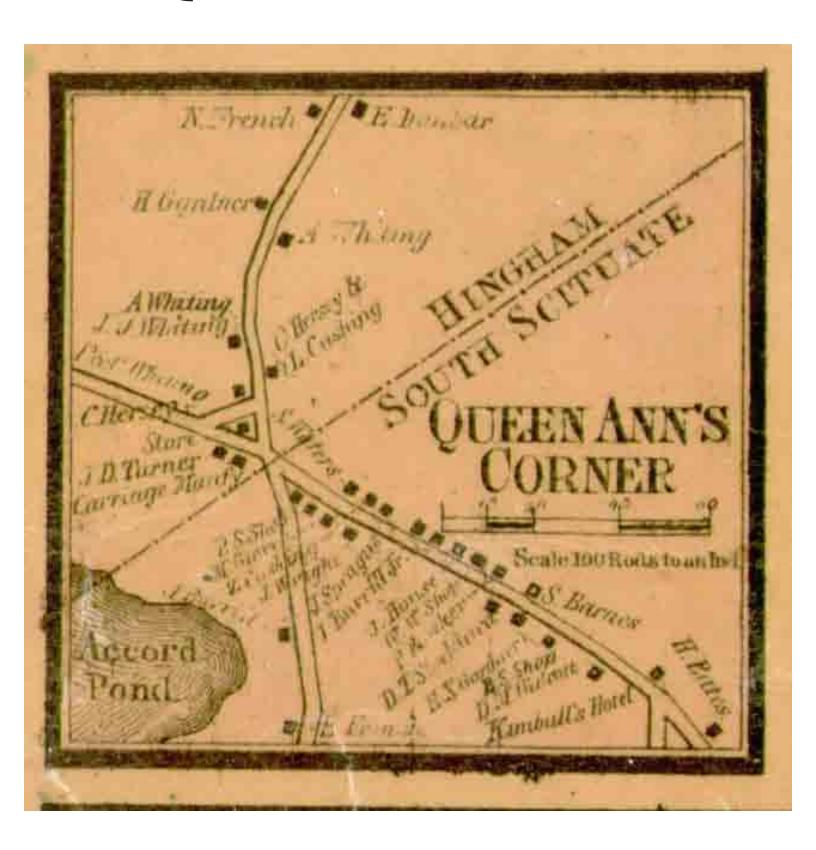
SOUTH SCITUATE



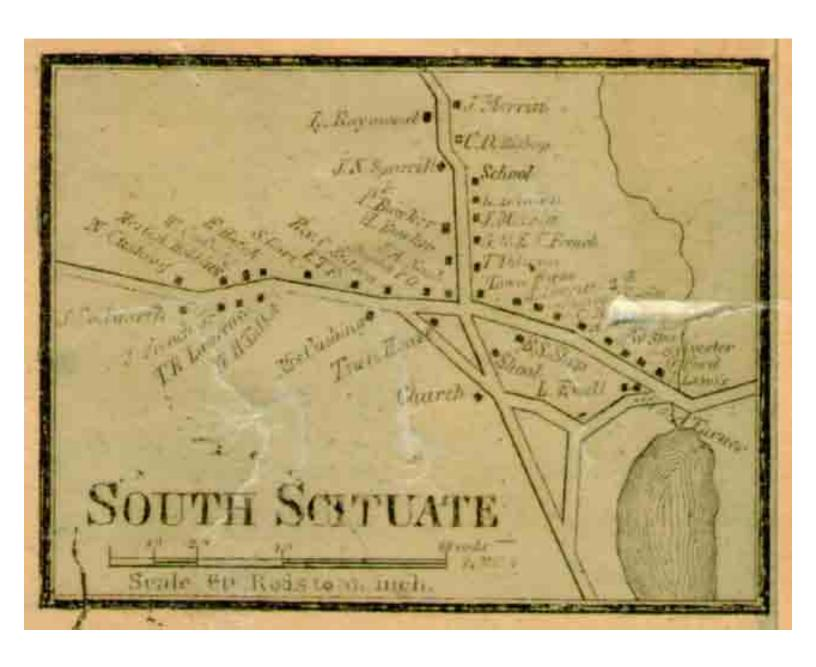
Part of South Scituate



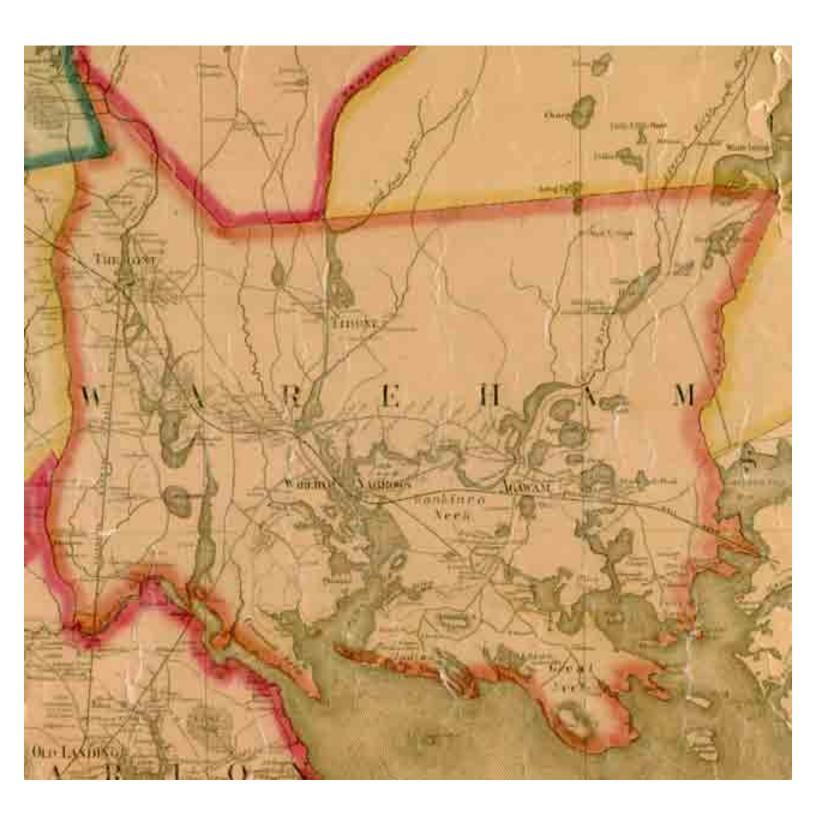
Queen Ann's Corner



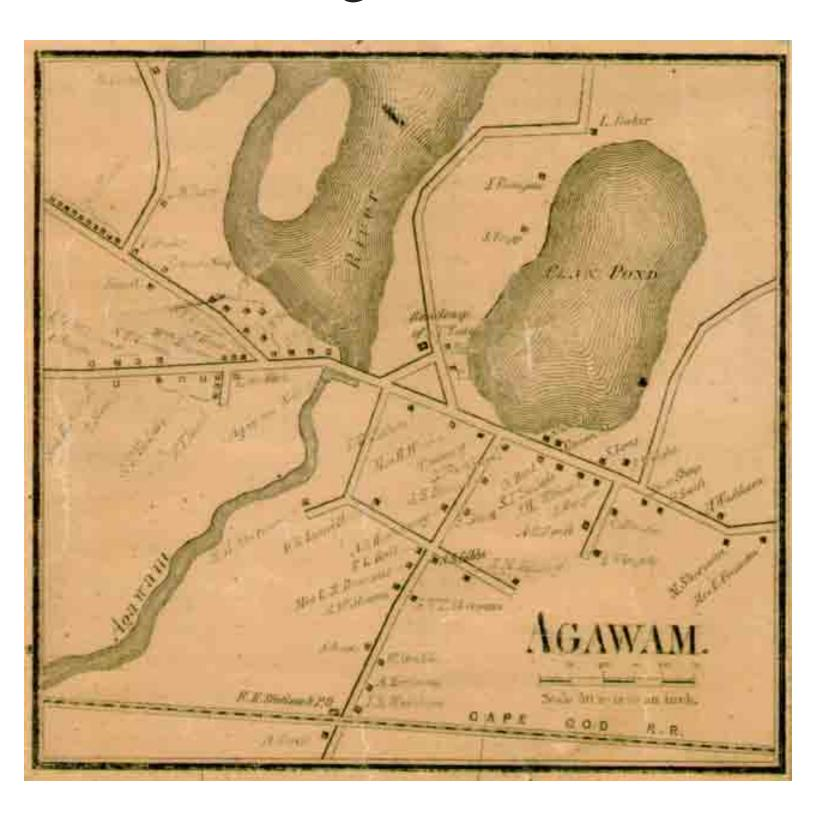
South Scituate



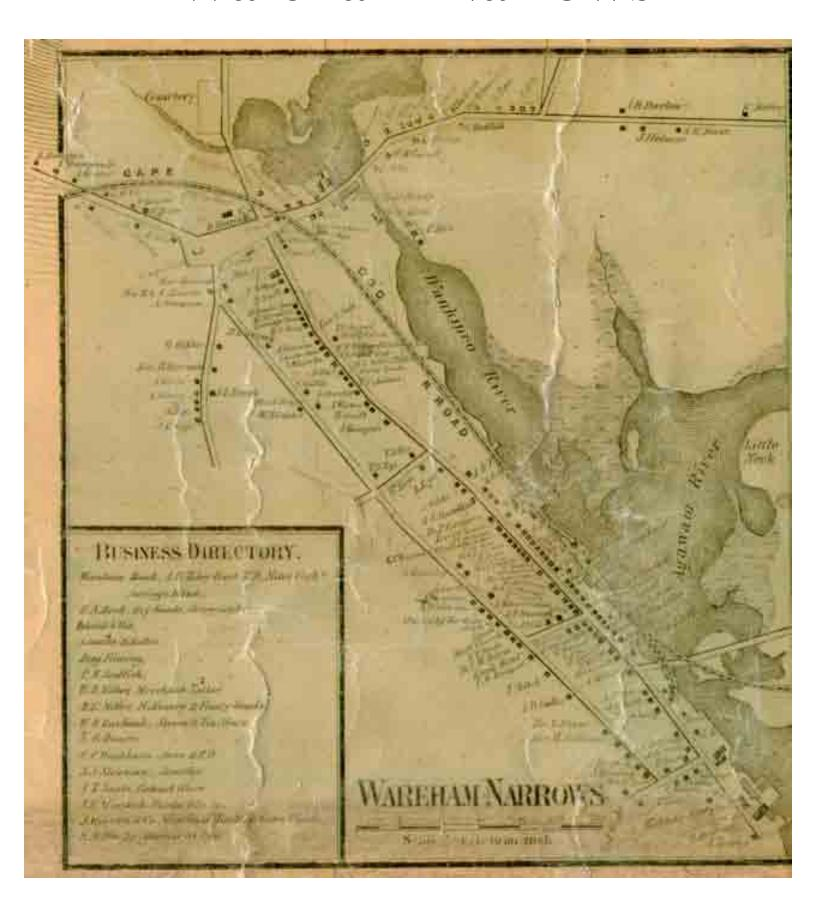
WAREHAM



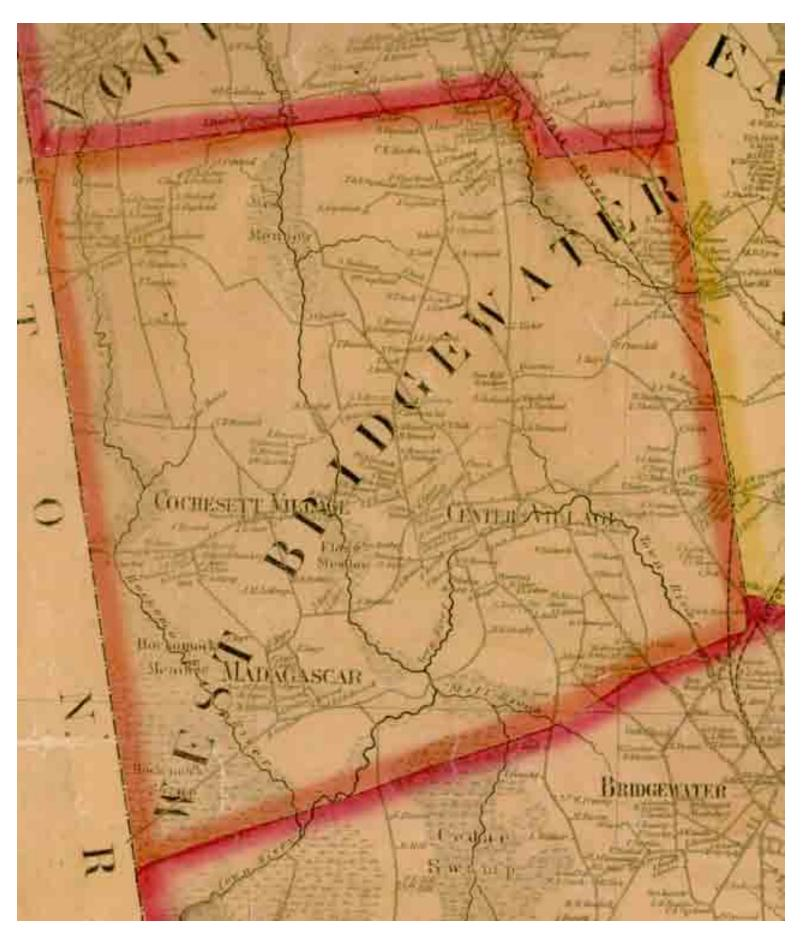
Agawam



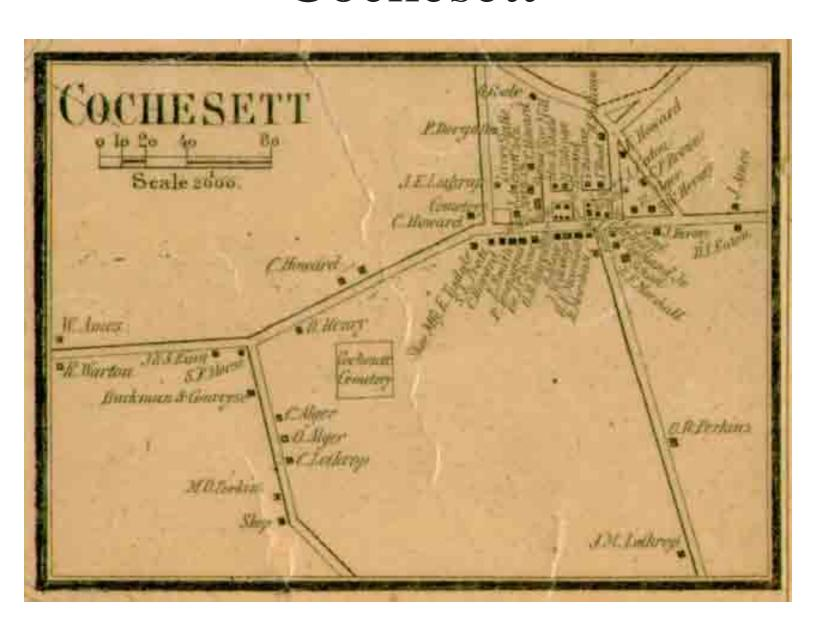
Wareham Narrows



WEST BRIDGEWATER



Cochesett



West Bridgewater



Data and Pictures

In addition to the many detailed village maps, the margins of the 1857 map also contain some historical data and several pictures.

Geological Map Table of Distances State Alms House / Statistics Landing of Pilgrams 1620 Plymouth Court House Private House Old Meeting House Hingham Peirce Academy Middleborough Pilgrim Hall Plymouth Res. Hon. Daniel Webster

Geological Map

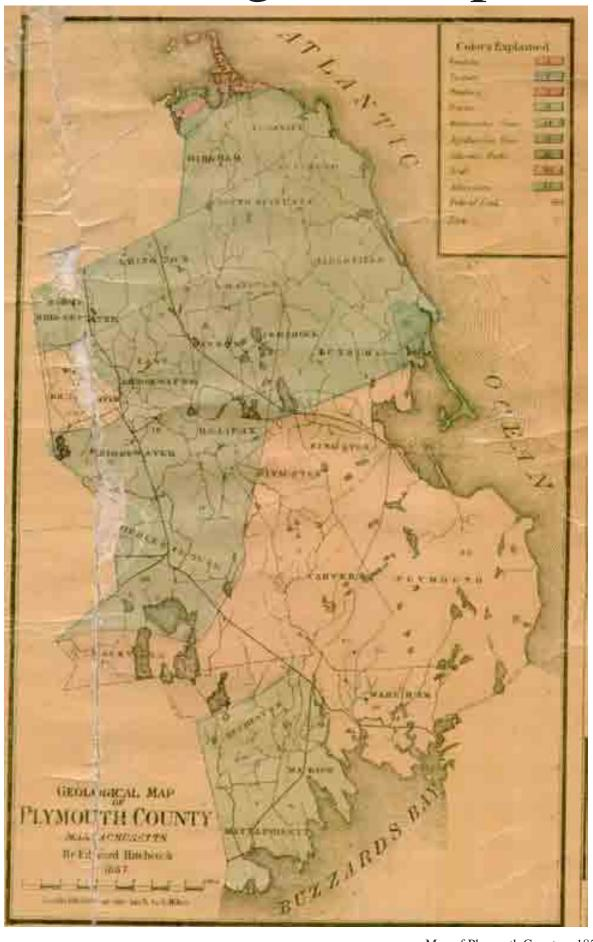
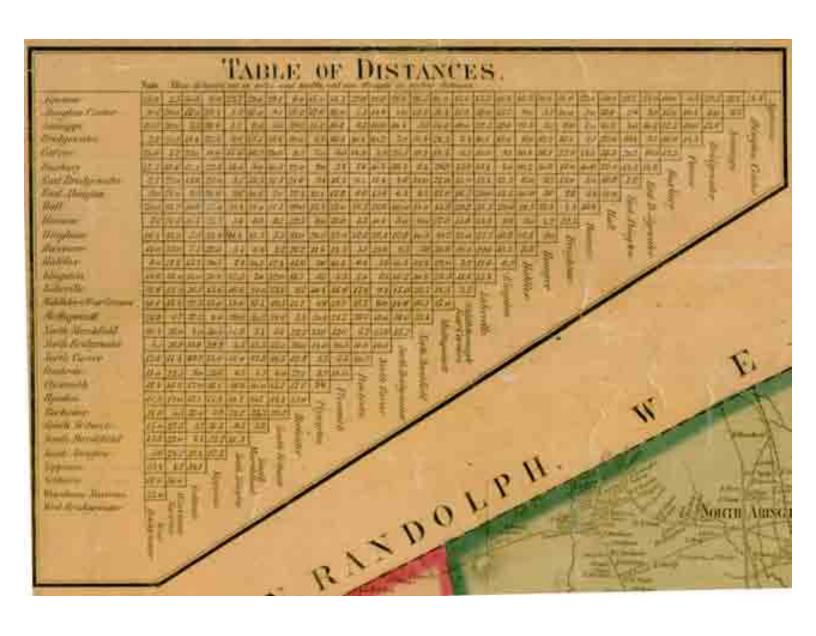


Table of Distances



State Alms House / Statistics



Landing of the Pilgrims 1620



Plymouth Court House




Private House (damaged picture)




The Old Meeting House in Hingham Erected 1681



Peirce Academy



Pilgrim Hall Plymouth



Daniel Webster House Marshfield Mass.

